

CITY OF ST. PETERSBURG, FLORIDA

PLANNING AND DEVELOPMENT SERVICES DEPARTMENT
URBAN PLANNING AND HISTORIC PRESERVATION DIVISION

STAFF REPORT

Community Planning and Preservation Commission Certificate of Appropriateness Request

Report to the Community Planning and Preservation Commission from the Urban Planning and Historic Preservation Division, Planning and Development Services Department, for Public Hearing and Executive Action scheduled for **Tuesday, September 8, 2020 at 2:00 p.m.**, by means of communications media technology pursuant to Executive Order 20-69 issued by the Governor on March 20, 2020, and Executive Order 2020-12 issued by the Mayor on April 9, 2020. Everyone is encouraged to view the meetings on TV or online at www.stpete.org/meetings.

According to Planning and Development Services Department records, no member of the Community Planning and Preservation Commission resides or has a place of business within 2,000 feet of the subject property. All other possible conflicts should be declared upon the announcement of the item.



AGENDA ITEM: CITY FILE NO.: 20-90200056 & 20-54000035

REQUEST: **20-90200056 (Page 5)**

Review of a Certificate of Appropriateness for the construction of a front circular driveway at the property of 315 22nd Ave NE, a contributing resource to the Granada Terrace Local Historic District

20-54000035 (Page 9)

Approval of three (3) Variances to the Land Development Regulations in the City Code for a circular driveway in the front yard at 315 22nd Avenue NE:

- 1. A variance to the Neighborhood Traditional (NT-3) zoning district Building Design Standards to allow a circular driveway and vehicular parking to be located in the front yard
- 1. A variance to increase the maximum 45% impervious surface allowance for front yards to 51%
- 2. A variance to eliminate the minimum lot width requirement of 60 feet for a circular driveway

OWNERS: Craig & Elizabeth Provencher

AGENT: Kelly Sedivy

PARCEL ID NO.: 07-31-17-32562-007-0160

PROPERTY ADDRESS: 315 22nd Avenue Northeast

LEGAL DESCRIPTION: GRANADA TERRACE ADD BLK 7, (GRANADA TERRACE HISTORIC

DISTRICT) LOT 16

ZONING: NT-3

Contents

Overview	3
Property History and Background	4
Project Description	5
Review of Certificate of Appropriateness (20-90200056)	5
General Criteria for Granting Certificates of Appropriateness and Staff Findings	5
Additional Guidelines for Alterations	7
Summary of Findings, Certificate of Appropriateness Review	8
Variance to Land Development Regulations (20-54000035)	9
VARIANCE DATA	9
REQUEST:	9
CONSISTENCY REVIEW COMMENTS:	10
Public Comments	18
Staff Recommendations and Conditions of Approval	18
Certificate of Appropriateness Request (20-90200056)	18
Variance Request (20-54000035)	18

Overview

The application considerations herein proposes both the alterations to the designated local historic landmark through a Certificate of Appropriateness (COA) review and a request for three Variances to the Land Development Regulations in the City Code that are required in order to allow a circular driveway within the front yard. Section 16.70.015 and 16.80.010 of the City Code requires the CPPC to act on historic and archaeological matters, including acting as the Land Development Regulation Commission (LDRC) for the purposes of and as required by the Community Planning Act to review and evaluate proposed modifications to the Land Development Regulations related to historic and archaeological preservation, to review and evaluate proposed historic designations, certificates of appropriateness and any other action to be performed pursuant to the Historic and Archaeological Preservation Overlay Section.

This report addresses first a review of the COA and then a review of the Variance applications.

Property History and Background

The Mediterranean Revival house at 315 22nd Ave NE ("the subject property") is listed as a contributing resource to the Granada Terrace Local Historic District (88-02). It is additionally recorded as FMSF no. 8PI000409, a contributing resource to the North Shore National Register District.

The single-family residence and detached garage were built in 1935 by John H. Bull Co. The house and garage were constructed only on Lot 16. The two-car garage was accessed through the 15 feet alley in the rear. Today, the garage has been converted to an Accessory Living Space and 2-paved parking spaces are located to the rear of the lot accessed from the alley.




Figure 1: Depiction of the almost completed house at 315 22nd Ave NE, published in the *St. Petersburg Times* on September 26, 1935.

Prior to 2015, the subject lot was included in the parcel containing Lot 17, which served as a side yard with additional vehicular access. In 2015, the two lots (Lots 16 and 17) were the subject of a Lot Split that created two buildable lots, as recognized by a Buildable Lot Verification Letter 15-42000059. The lots meet the required lot size for the NT-3 district (7,620 s.f.). However, the subject lot (Lot 16) is 55-feet in width and does not meet the NT-3 minimum lot width requirement of 60-feet. At the time of the lot split, conditions were set forth regarding any future development on the subject lot based on the Code requirements. These conditions included:

- All vehicular access to be accomplished through the alley to the north of Lot 17, for both Lots 16 and 17.
- All parking for the new and existing structures will need to be located behind the principal structures on each site.
- Any new development shall meet the setbacks for NT-3 for development on Lot 17: Section 16.20.010 Neighborhood Traditional Single-family NT-3. No variances to setbacks can be supported by staff for development on Lot 17 or for work on Lot 16, as any hardship would have been self-created by the division of the lots, other than that required for tree preservation.

The above conditions are based on the zoning requirements of the Land Development Code at the time of the Buildable Lot Verification Letter. These conditions were communicated to the property owner and agents representing the property at the time of the lot split.

In 2016, Lot 17 (that was contained in the original two-lot parcel) submitted a Certificate of Appropriateness for a new single family-structure, and a Variance under a separate cover for a circular driveway. The Variance for the circular driveway included vehicular parking in the front yard and the elimination of a separate pedestrian sidewalk connection from the front entry to the street. Lot 17 is 60 feet in width; therefore, a variance to the lot width was not required. The request for a circular driveway and the elimination of the pedestrian walkway from the front entrance to the sidewalk was denied with a 7-0 vote by the CPPC.

Project Description

This application (Lot 16) proposes the installation of a circular front concrete driveway that will take up most of the front yard. A portion of the existing concrete pedestrian walkway, which was part of the original design as seen in in Figure 1, will be removed. Also, the proposed concrete driveway will almost touch the front of the house and will have a width of 12 feet.

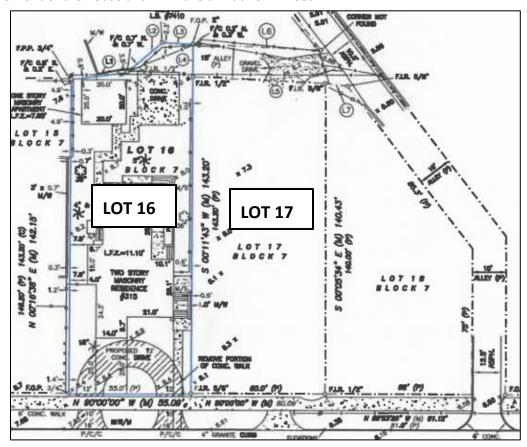


Figure 2: Proposed site plan with new circular front driveway

Review of Certificate of Appropriateness (20-90200056)

General Criteria for Granting Certificates of Appropriateness and Staff Findings

1. The effect of the proposed work on the landmark or the property upon which such work is to be done.

Inconsistent

The subject property is a contributing resource within the Granada Terrace Local Historic District. The proposed work will alter the function of the front yard from a pedestrian to a vehicular focused space. As evidenced from the 1935 depiction of the house, the front yard space was intended to function as a pedestrian connection to the public street.

In addition, the proposed driveway will be very close to the contributing house, leading to concerns that the historic resource could be damaged in the future.

2. The relationship between such work and other structures on the landmark site or other property in the historic district.

Inconsistent

The proposal will introduce of a non-conforming feature that is highly visible and will lead to a further degradation of the character of the historic district. Traditionally, parking and driveways in this neighborhood were located in the rear with alley access. For properties that did not have access to a rear alleyway, straight, ribbon concrete driveways were constructed with access to the front property line, but the driveways were located to the side of the houses and did not take up the front yard, as seen below in Figure 3.

As mentioned in the application, there are other properties in the Granada Terrace Historic District that have front circular driveways. It appears from aerial photographs that many of these driveways were installed the 1970s and early 1980s, prior to the designation of the local historic district in 1988. The applicant also included properties as examples that are not located in the Granada Terrace Local Historic District, and therefore would not have required a Certificate of Appropriateness Review.

Staff could not find an approved COA for a new front driveway in Granada Terrace since the district was formed.




Figure 3: Photograph of 2402 Brevard Rd NE with ribbon driveway in the side yard published in the *St. Petersburg Times* on January 19, 1929.

3. The extent to which the historic, architectural, or archaeological significance, architectural style, design, arrangement, texture and materials of the local landmark or the property will be affected.

Inconsistent

The proposed project will result in the installation of a non-conforming driveway design that goes against the tradition of how the vehicle was featured in the Granada Terrace neighborhood. Similar to most other 1920s traditional neighborhoods in St. Petersburg, the automobile and garages were treated as utilitarian necessity that were relegated to rear alleyways. Due to Granada Terrace's unique layout, a few of the streets did not have rear alleyways, and

City File: COA 20-90200056 and Variance 20-54000035

therefore a front driveway had to be included, but these driveways were installed in the side yards and were not prominent front yard features. To allow the introduction of more front circular driveways will alter the design intent for the role of the automobile and could lead to a loss of integrity for the district.

4. Whether the denial of a Certificate of Appropriateness would deprive the property owner of reasonable beneficial use of his or her property.

Information not provided

5. Whether the plans may be reasonably carried out by the applicant.

Consistent There is no indication that the applicant cannot carry out the proposal.

6. A COA for a noncontributing structure in a historic district shall be reviewed to determine whether the proposed work would negatively impact a contributing structure or the historic integrity of the district. Approval of a COA shall include any conditions necessary to mitigate or eliminate negative impacts.

Not The subject property is a contributing property. **applicable**

Additional Guidelines for Alterations

1. A local landmark should be used for its historic purpose or be placed in a new use that requires minimal change to the defining characteristics of the building and its site and environment.

Consistent The subject property is, and will continue to be, a single-family residence.

2. The distinguishing historic qualities or character of a building, structure, or site and its environment shall be preserved. The removal or alteration of any historic material or distinctive architectural features shall be avoided when reasonable.

Inconsistent As noted above, the proposal will introduce an element that is not traditional to the character of Granada Terrace and will have a negative impact on the integrity of the district.

3. Each property shall be recognized as a physical record of its time, place, and use. Changes that create a false sense of historical development, such as adding conjectural features or architectural elements from other buildings without sufficient documentary evidence, shall not be undertaken.

Inconsistent Documentation shows that the original intent of this property, during the period of significance of the historic district, was to prioritize pedestrian walkway connections in the front over vehicular access, which was provided in the rear.

4. Most properties change over time; those changes that have acquired historic significance in their own right shall be retained and preserved, as appropriate.

Not applicable

City File: COA 20-90200056 and Variance 20-54000035

- 5. Distinctive features, finishes, and construction techniques or examples of craftsmanship that characterize a property shall be preserved.
 - **Inconsistent** The proposal will introduce a new feature that will change the character and design intent of the contributing resource.
- 6. Deteriorated historic features shall be repaired rather than replaced. Where the severity of deterioration requires replacement of a distinctive feature, the new feature shall match the old in design, texture, and other visual qualities and, where reasonable, materials. Replacement of missing features shall be substantiated by documentary, physical, or pictorial evidence.

Inconsistent

This request will change the layout of the front pedestrian walkway that was featured as part of the original design as evidenced in Figure 1. The proposed front, circular driveway will introduce a new feature that does not match the visual qualities of the traditional front yard for Granada Terrace, where the front yard primarily functioned as a pedestrian connection. Instead, the proposal will create a driveway and vehicular access that will serve as the primary function of the front yard.

7. Chemical or physical treatments, such as sandblasting, that cause damage to historic materials shall not be used. The surface cleaning of structures, if appropriate, shall be undertaken using the gentlest means possible.

Not No harsh treatments have been proposed or observed. **Applicable**

8. Significant archaeological resources affected by a project shall be protected and preserved if designated pursuant to this section. If such resources must be disturbed, mitigation measures shall be undertaken.

Not The subject property is not located within a known archaeological sensitivity applicable area.

Summary of Findings, Certificate of Appropriateness Review

Staff evaluation yields a finding that the following criteria are **NOT** met by the proposed project:

- General Criteria for Granting Certificates of Appropriateness: 3 of 4 relevant criteria are **NOT** met and found to be inconsistent.
- Additional Guidelines for Alterations: 4 of 5 relevant criteria are NOT met and found to be inconsistent.

Variance to Land Development Regulations (20-54000035)

VARIANCE DATA

Structure/Standard	Required	Requested	Variance	Magnitude
Circular driveway and vehicular parking in the front yard	No circular driveway or vehicular parking is allowed in the front yard.	Circular driveway and vehicular parking in the front yard.	To allow a circular driveway and parking in the front yard.	100%
Increase to the maximum 45 % impervious surface allowance in the front yard	Maximum of 45% impervious surface in front yard (742 s.f.)	51% impervious surface in front yard (842 s.f.)	Increase of impervious surface (100 s.f.)	13.5%
Elimination of the minimum lot width for a circular driveway	60 feet minimum width for a circular driveway	A circular driveway	To allow a circular driveway on undersized lot	100%

REQUEST:

The applicant seeks variances to the following development criteria for a circular driveway in the front yard:

- 1. a variance to the Building Design Standards to allow a circular driveway and vehicular parking to be located in the front yard in the Neighborhood Traditional (NT-3) zoning district;
- 2. a variance to the maximum 45% impervious surface allowance in the front yard to 51%; and
- 3. the elimination of the minimum lot width requirement of 60 feet for a circular driveway.

Staff has reviewed the proposal and have the following concerns:

- The conditions on the lot are the results of a previous lot split. Specific conditions of the
 lot split indicated that parking is to be accessed from the alley, parking is to be located
 behind the front façade of the home, and no variances would be approved for further
 development on Lot 16 or 17 because any hardships were self-imposed due to the lot
 split.
- 2. The Variance request 16-54000053 for a circular driveway on the adjacent Lot 17 for the new single-family home was denied with a unanimous vote on October 11, 2016.
- 3. The additional impervious surface in the front yard over the allowable 45% may cause additional stormwater runoff onto 22nd Ave NE during rain events.
- 4. The driveway is in close proximity to the 40-inch diameter-at-breast-height (DBH) Oak on Lot 17 to the east and may impact the health of the tree.
- 5. The proposed driveway provides pavement within a foot of the house which may cause damage to the home.

- 6. The driveway detracts from the historic nature of the home. With vehicles parking in the front yard, the structure becomes secondary to the vehicles.
- 7. The addition of driveways on a collector street when alleys are available creates safety hazards to pedestrians and bicyclists. The City's Complete Streets Program recommends limiting the use of private driveways to make roads safer for all modes of transportation including pedestrians, bicyclist and vehicles.
- 8. The City amended the Code in 2017 to address a minimum lot width for circular driveways based on turning radii, cars parked over sidewalks, and the addition of impervious surface. A circular driveway of substandard width and inadequate turning radius could result in vehicles backing into the sidewalk or the street to maneuver.

CONSISTENCY REVIEW COMMENTS:

The Urban Planning & Historic Preservation Department staff reviewed this application in the context of the following variance criteria excerpted from the City Code and found that the requested variance is **inconsistent** with these standards. Per City Code *Section 16.70.040.1.6 Variances, Generally,* the CPPC's review and decision shall be guided by the following factors:

- 1. Special conditions exist which are peculiar to the land, building, or other structures for which the variance is sought, and which do not apply generally to lands, buildings, or other structures in the same district. Special conditions to be considered shall include, but not be limited to, the following circumstances:
- a. Redevelopment. If the site involves the redevelopment or utilization of an existing developed or partially developed site.

The site contains an existing single-family residence with an Accessory Structure containing an Accessory Living Space in the rear of the lot accessed from the alley. The Accessory Structure was originally built and permitted as a 2-car garage. There are 2 paved parking spaces to the rear of the property No other redevelopment is occurring on-site. The owners are requesting this circular driveway for additional access and parking.

b. Substandard Lot(s). If the site involves the utilization of an existing legal nonconforming lot(s) which is smaller in width, length or area from the minimum lot requirements of the district.

The lot meets the minimum lot area of 7,620 s.f. for the NT-3 district. The minimum lot width for the NT-3 district is 60 feet and the lot width of the property is 55-feet in width which is 5 feet less than the required 60-feet minimum lot width. However, the property had contained both Lots 16 and 17 with a lot width of 115-feet. Through the previous owner's actions of a lot split in 2015, the lot became substandard in lot width and specific standards and conditions were placed on both Lots 16 and 17 to prohibit any vehicular access from 22nd Avenue Northeast.

c. Preservation district. If the site contains a designated preservation district.

The Preservation designation shall apply to all environmentally sensitive areas within the City that qualify under the criteria specified in the land development regulations. This criterion is not applicable.

City File: COA 20-90200056 and Variance 20-54000035

d. Historic Resources. If the site contains historical significance.

The subject property is located within the North Shore National Register Historic District and the Grenada Terrace Local Historic District. A separate request for Certificate of Appropriateness is included with this variance request. The subject property is a contributing resource to the North Shore National Register Historic District and the Granada Terrace Local Historic District. The subject property has a single-family structure on the site.

e. Significant vegetation or natural features. If the site contains significant vegetation or other natural features.

The subject lot does not contain any protected species of palms or trees in the front yard. However, the neighboring Lot 17 to the east has a large 40-inch DBH Oak tree within an approximate 4 feet of the property boundary. Any development or paved surface may impact the existing oak. The City Arborist recommends any driveway or paved area be located no closer than 10 feet, at a minimum, from the 40-inch DBH Laurel Oak to avoid root pruning from occurring within the tree's critical root zone, which would likely be fatal to the Laurel Oak.

f. Neighborhood Character. If the proposed project promotes the established historic or traditional development pattern of a block face, including setbacks, building height, and other dimensional requirements.

The proposed project does not promote the established historic or traditional development pattern of the block face, including the provision of a circular driveway, additional pavement in the front yard, and the parking of cars in front of the single-family structure.

It is reasonable that the single-family homes on the block be compliant to the development regulations of the district which would make a positive contribution to the neighborhood. However, the requested additional impervious surfaces, parking in front of the main single-family structure and additional driveway accesses on the roadway does not promote the character of the block face or neighborhood. The block face consists of 5 lots. The interior 3 lots have access to an alley that connects between 22nd Ave NE and Brevard Rd NE. The lot at the west end of the block face is a corner lot with no alley access and its driveway connects to Brevard Rd NE. The lot at the eastern end of the block face is a through-lot that abuts 22nd Ave NE, Locust St NE and Coffee Pot Blvd NE. It has a circular driveway accessing Locust St NE, a neighborhood street. All lots access a side street or alley except 335 22nd Avenue which has a circular driveway that appears to have been installed in the 1970s and early 1980s, prior to the 2007 Zoning Code changes that limit the driveways in the front yard. The 335 22nd Ave NE lot is 75 feet deep with a triangular-shaped rear yard leaving no area for rear parking.

All lots on the block face appear to meet the impervious surface requirement of a maximum of 45% impervious surface within the front yard with the exception of 335 22nd Ave NE that has a circular driveway in the front yard.

All lots on the block meet the NT-3 minimum lot width requirement of 60 feet with the exception of the subject property with a lot width of 55 feet.

In summary, there is only one lot on the block face with a circular driveway in the front yard which also has an impervious surface over the maximum allowable 45% in the front yard.

g. Public Facilities. If the proposed project involves the development of public parks, public facilities, schools, public utilities or hospitals.

This criterion is not applicable.

2. The special conditions existing are not the result of the actions of the applicant;

The special conditions of this property were self-imposed by the previous owner who divided the property. Certain conditions of approval were imposed upon the division of Lots 16 and 17, and are part of the lot record, available at the City of St. Petersburg. The conditions included:

- All vehicular access to be accomplished through the alley to the north of Lot 17, for both Lots 16 and 17.
- All parking for the new and existing structures will need to be located behind the principal structures on each site.
- Any new development shall meet the setbacks for NT-3 for development on Lot 17: Section 16.20.010 Neighborhood Traditional Single-family NT-3. No variances to setbacks can be supported by staff for development on Lot 17 or for work on Lot 16, as any hardship would have been self-created by the division of the lots, other than that required for tree preservation.

There was no formal appeal of these conditions by the property owner at the time the conditions were imposed.

3. Owing to the special conditions, a literal enforcement of this Chapter would result in unnecessary hardship;

A literal enforcement of this Chapter would not result in unnecessary hardship. Access is currently provided to the lot through an alley, 15-feet in width, which dead ends into the rear of the lot. There is adequate space on-site for parking to the rear of the lot. The lot is 55 feet in width which is less than the minimum lot size for the NT-3 district. However, it must be noted that the lot size was self-imposed by the previous owners related to the lot split.

The applicants have indicated that delivery vehicles and visitors have to slow down on 22nd Ave NE to locate their home. Most delivery vehicles use a GPS digital system to locate the home and a circular driveway will not assist in the location of the home. Staff recommends that a larger numerical street numbers be used to identify the home.

In addition, national chain delivery vehicles, such as Amazon or UPS, typically do not park in private driveways along collector streets because of their time schedule and because delivery vans and trucks require a larger turning radius than a passenger vehicle. Any delivery vehicle which pulls into the driveway would then have to back-out into traffic causing danger for both pedestrians and vehicles. While circular driveways allow for a vehicle to pull through, if another vehicle is in the driveway then any additional vehicle will be required to back out across a pedestrian sidewalk and into traffic. In addition, delivery vehicles must maneuver around irrigation heads and shrubs when the radius does not match the minimum for their vehicles.

4. Strict application of the provisions of this chapter would provide the applicant with no means for reasonable use of the land, buildings, or other structures;

The owner currently has reasonable use of land. The owner currently uses access from the alley. The property meets and exceeds the minimum lot area of the NT-3 district. While the lot width is less than the minimum for the NT-3 district, access is still available from the alley.

5. The variance requested is the minimum variance that will make possible the reasonable use of the land, building, or other structure;

A circular driveway within the front yard is not required. A 15 feet wide rear alley allows vehicular access to the property.

6. The granting of the variance will be in harmony with the general purpose and intent of this chapter;

The request is not consistent with the Land Development Regulations or the St. Petersburg Complete Streets Implementation Plan. Driveway standards are imposed to support walkability by improving pedestrian and vehicular safety and reinforcing the traditional character of the neighborhood. The required permeable area of the front yard serves to limit surface water runoff into the public stormwater system. The parking regulations are designed to encourage parking configurations that do not disrupt the City's traditional streetscape.

The proposed project can be disruptive to the historical significance of the traditionally designed property, where the vehicle is secondary to the structure and the pedestrian. The property owner indicates that there was a circular driveway previously. However, it is noted that the original design did not include a circular drive but rather a 2-car garage that has been converted to a Living Space. The circular driveway was on Lot 17 located to the side of the single-family structure. With the division of Lots 16 and 17 in 2015, the circular driveway was demolished and is being replaced with a single-family residence. To place a circular in front of the home is not in keeping with the original design or the historic nature of the property.

The granting of the variance would not be in harmony with the general purpose and intent of Chapter 16. In fact, the Variance is in conflict with the following Sections of the Code and the St. Petersburg Complete Streets Implementation Plan:

SECTION 16.20.010. - NEIGHBORHOOD TRADITIONAL SINGLE-FAMILY DISTRICTS

Section 16.20.010. – Neighborhood Traditional Single-Family Districts (NT)

Common features of these districts include:

Narrow rectangular lots facing the avenue.

Houses built toward the front of the lot with reduced setbacks.

Front porches and primary entrances facing the avenue.

Sidewalk connections leading to the public sidewalk and the street.

Vehicular access from the rear alley instead of driveways in front yards.

Recognized architectural styles with consistent and appropriate materials

Response: The requested variance does not meet two of the above characteristics including the sidewalk leading to the street and the vehicular access from the rear alley instead of driveways in front yards.

Section 16.20.010.2. - Purpose and intent.

The purpose of the NT district regulations is to protect the traditional single-family character of these neighborhoods, while permitting rehabilitation, improvement and redevelopment in a manner that is consistent with the scale of the neighborhood. The standards for each of the NT

districts are intended to reflect and reinforce their unique character. Street standards are intended to preserve the alley system as a mechanism to provide limited access for parking and utility functions in the rear of the site.

Response: These regulations have changed over time to promote walkability, improve pedestrian and vehicular safety, and reinforce the traditional character of the neighborhood.

Section 16.20.010.11. - Building and Site Design

Vehicular Connections and Parking

- "1. Access for new garages and driveways shall be designed to take advantage of the first available alternative in the following prioritized list:
- a. Driveways and garage doors shall face the alley;
- b. Where no alley exists, driveways and garage doors shall face the side street and shall be restricted to the rear one-third of the lot;
- c. Where access via the rear third of the lot is not possible and/or the alley is unable to be traversed with a vehicle due to physical obstructions or barriers, driveways and garage doors shall be permitted within the front two-thirds of the lot facing the side street;
- d. In the absence of an alley and a side street, a single lane width curb cut and driveway shall be allowed which shall be located to the side of the principal structure. Required parking shall be allowed only behind the front façade line of the principal structure, including the porch, if any."

Response: Based on *Section 16.20.010.11* the first available alternative parking is the driveway from the alley. This site clearly has access to the alley which has been used as access for years. The regulations only allow a single lane curb-cut with parking <u>behind the front façade</u> when no other access is available.

Section 16.20.010.11 continues to state:

- "2. When a driveway is allowed in the front yard, not more than one curb cut shall be allowed for each property except as follows:
 - a. Where the property is abutting a major street identified on the Future Major Streets Map within the Comprehensive Plan; and
 - b. Where in accordance with the access requirements of this section, the only available access point is from the major street; and
 - c. Where a circular driveway and second curb cut is necessary to permit vehicles to enter and exit the major street in a forward motion. Pursuant to this section, a second curb cut shall only be approved for the purpose of improved traffic safety and shall not be approved for other ancillary uses, such as access to accessory parking spaces or the maneuvering of domestic equipment."

This Section allows more than one driveway in the front yard as an exception when all three criteria are met. The property meets the first criteria as it is located on a Collector Street as identified on the Future Major Streets Map. However, it does not meet the requirements of the second and third criteria. Access onto 22nd Avenue is not the only available access point from 22nd Avenue as the property has access to an alley and the circular driveway is being requested as

accessory parking and for delivery vehicles. Most delivery vans have a larger turning radius than a passenger vehicle and would not be able to use the driveway. Delivery companies have specific driving and parking guidelines concerning the delivery of packages on collector roads. If there is another vehicle in the driveway, a potentially hazardous situation can be created for pedestrians, bicyclists, and vehicles as a delivery vehicle backs-out of the driveway into traffic. The addition of driveways to collector streets is not improving traffic based on the City's Complete Street Program, which implements the City's goal of making streets safer for all users. One of the Complete Streets Program goals is to limit the number of driveways on the City streets.

SECTION 16.40.060. - LANDSCAPING AND IRRIGATION; TREE PROTECTION

16.40.060.2.1.2. - Additional requirements for new and existing one- and two-unit residential properties.

A. Required permeable green space for yards abutting streets. Required front yards and required side yards abutting streets shall be maintained as permeable landscaped vegetative green space with the exception of driveways, walks, patios and similar paved areas and non-organic mulch areas, which areas combined shall not exceed 25 percent of the required yard area for corner lots and 45 percent of the required yard area for inside lots.

Response: Impervious surface areas are not allowed to exceed 45% in the front yard. The approximate impervious surface is approximately 51% exceeding the requirement by 6%.

SECTION 16.40.090. - PARKING AND LOADING, DESIGN STANDARDS

Section 16.40.090.3.3. Development standards for private one- and two-family properties

6.b. Circular driveway. The circular portion of a driveway shall measure no less than ten feet in width and no more than 14 feet in width, no more than 14 feet as the driveway crosses the property line and no more than 20 feet at the curb, which includes a three-foot by seven-foot triangular flare. Circular driveways are not allowed on lots less than 60 feet wide.

Response: The lot width requirement of 60 feet was added to the Code in the amendments approved in July 2017 to specifically limit lots under 60 feet in width from having circular driveways.

Section 16.40.090.3.3. Development standards for private one- and two-family properties

6. e. Zoning specific criteria.

1. When a property is located within a traditional zoning district, any new, reconstructed or reconfigured driveway shall be no wider than 20 feet within the property boundaries, 12 feet as the driveway crosses the property line and 16 feet at the curb, which includes a two feet by seven feet triangular flare. Circular driveways within the front or street side yards are prohibited, except as otherwise allowed by the building design standards of the zoning district.

Response: Paragraph 6.e. prohibits circular driveways from the front and side streets except as provided in the building design standards for NT-3 *Section 16.20.010.11. - Building and Site Design* which is addressed above and limits driveways to alleys. As discussed above, the site does not meet the 3 criteria for front yard parking.

Section 16.40.090.3.3. Development standards for private one- and two-family properties

8. Impervious surface coverage. The maximum impervious surface ratio is limited to those areas within the boundary of the private property and does not include the public right-of-way. For interior lots, no more than 45 percent of the land area between the front property line and front building setback line may be paved or covered with impervious surface materials.

Response: Paragraph 8 also limits the maximum amount of impervious surface allowed within the front yard to 45%. The proposed plan has approximately 51% impervious surface which is a variance of 6%. Similar to Section 16.40.060.2.1.2.

CITY OF ST. PETERSBURG COMPLETE STREETS IMPLEMENTATION PLAN

"The City of St. Petersburg Complete Streets Program rethinks how we design our roads and encourage lower overall speeds. It aims to provide safer choices for all modes of transportation. A fundamental principle guiding the approaches and designs is increased safety and comfortable mobility options. The Complete Streets Program is a recognition of the need to address the issue of traffic safety at a system level. Highlights of the City's plan is to protect the pedestrian realm and traditional pattern of development in neighborhoods by limiting the abandonment of public rights of way or alleys and controlling the design and placement of private driveways."

Response: In May 2019, the City Council voted to approve the City's Complete Streets Plan. The proposed variance request is not consistent with the objective of the Complete Streets Plan that limits the use of private driveway to make roads safer for all modes of transportation including pedestrians, bicyclists and vehicles.

7. The granting of the variance will not be injurious to neighboring properties or otherwise detrimental to the public welfare; and,

The approval could be injurious to the neighborhood by allowance of additional driveways in locations where alleys exist. This addition of driveways on a collector roadway creates additional hazards to other vehicles, pedestrians and bicycles, when there is a vehicle in the driveway preventing the ability for a second vehicle or delivery van to drive though. In addition, with small turning radius, the car may tend to park over the sidewalk blocking pedestrian traffic and creating a hazard for pedestrians.

The variance to the front yard impervious surface area creates additional stormwater runoff onto 22nd Avenue.

While there are circular driveways along 22nd Avenue between 1st Street and Cherry Street, Staff has noted that 6 of the lots within this area do not have alley access, and 5 lots are through lots, requiring access to 22nd Avenue per code. It is important to note that no circular driveways have been permitted along this section of 22nd Avenue since 2014. In 2017, the Code was amended requiring a minimum lot width of 60-feet for a circular driveway.

8. The reasons set forth in the application justify the granting of a variance;

The reasons provided in the application do not justify the granting of the variance. The applicant's justifications are as follows:

 Delivery vehicles and friends have difficulty finding their home and circle around the block creating more traffic. **Response:** Most delivery services use GPS tracking applications when locating addresses. However, it is recommended that larger house numbers may assist guests and delivery drivers to identify the home.

 Delivery vehicles stop on the street with hazard lights creating unsafe conditions. The circular driveway would be safer.

Response: Delivery vehicles such as delivery vans have larger turning radius from passenger vehicles. They would not be able to maneuver the turn on a lot 55 feet in width, thereby having to stop on the street or side street to deliver a package. If another vehicle is in the driveway, the delivery vehicle would have to back-out onto a collector street creating a safety hazard to other vehicles, pedestrians and bicyclists.

• Delivery services are different now than from when Lot 16 & 17 were split in 2015 with more service and with COVID.

Response: Allowing the circular driveway on this property would allow a precedent for other undersized properties, with access to alleys, located on along collector streets to have driveways in the front yard. This would multiply the number of driveways on the City's streets creating safety hazards to vehicles, bicyclists, and pedestrians.

• The provision of a circular driveway would provide a unified look on 22nd Avenue.

Response: While the look may be similar to other property's with circular driveways, that is not the standard for the NT-3 zoning category, Historic Old Northeast Neighborhood, and the Granada Terrace Local Historic District.

9. No nonconforming use of neighboring lands, buildings, or other structures, legal or illegal, in the same district, and no permitted use of lands, buildings, or other structures in adjacent districts shall be considered as grounds for issuance of a variance permitting similar uses.

Based on *Section 16.60.030.1* the term "nonconforming" means that a use, structure, lot or site was lawful when the use commenced, the structure was constructed, or the lot or site was established but became unlawful by the adoption or amendment of this chapter. A structure lot or site becomes nonconforming if the size, building setbacks, **parking**, or other characteristic does not comply with a requirement of this chapter. The regulations permit nonconformities to continue until they are removed. These regulations do not encourage the survival of nonconformities and do not allow nonconformities to be enlarged upon, expanded, or extended. Existing nonconformities shall not be used to justify the addition of new uses or structures prohibited in the district.

While the applicant has provided a list of other circular driveways in the neighborhood, each of these properties have an alley and are considered nonconforming based on the current Code regulation that requires properties to access from the alley in NT districts, unless a variance was granted. Some of these properties have additional nonconformities which would not allow them to be considered as grounds for this circular driveway to be approved, including:

- Nonconforming lot width (Section 16.40.090.3.3)
- Nonconforming front yard pervious surface (Sections 16.40.060.2.1.2. and 16.40.090.3.3)
- Does not meet driveway specifications (Section 16.40.090.3.3)

Public Comments

The applicant has submitted the Neighborhood Worksheet with 13 signatures of neighbors in support of the application. Included in the application are letters from 11 of the 13 neighbors who signed the Neighborhood Worksheet.

Robin Reed, Chair, Planning & Preservation Committee, Historic Old Northeast Neighborhood Association (HONNA), contacted the City Staff with strong concerns about the Variance request and submitted a letter in opposition to the Variance and the Certificate of Appropriateness from HONNA (see attached letter in Appendix E).

Staff Recommendations and Conditions of Approval

Certificate of Appropriateness Request (20-90200056)

Based on the 2015 conditions of approval for lot split and a determination of general consistency with Chapter 16, City Code of Ordinances, staff recommends that the Community Planning and Preservation Commission **DENY** the Certificate of Appropriateness request for the alteration of the property 315 22nd Ave NE.

Variance Request (20-54000035)

Based on the 2015 conditions of approval for a lot split and a review of the application according to the stringent evaluation criteria contained within the City Code, the staff recommends the Community Planning and Preservation Commission **DENY** the requested variances.

CONDITIONS OF APPROVAL: If the variances are approved consistent with the site development plan submitted with this application, the Planning & Development Services Department Staff recommends the approval shall be subject to the following:

- All effort shall be made to protect the health and continued existence of the 40-inch DBH Oak in the neighboring front yard to the east (Lot 17). The driveway shall be located no closer than 10 feet from the 40-inch Oak located on the abutting east property. This is to avoid root pruning from occurring within the tree's critical root zone, which would likely be fatal to the Oak. Any necessary root pruning shall be properly performed under the supervision of an ISA Certified Arborist.
- 2. There shall be a minimum green space of 3-feet from the front protruding corner of the single-family structure to the closest driveway edge. This area shall remain as vegetated green space with shrubs or groundcover.
- The front yard impervious surface cannot exceed 51% of impervious area in the front yard and no further impervious surfaces shall be added, including but not limited to pavers, walkways, patios or parking pads.
- 4. The owners shall keep all vegetation maintained to less that 36-inches in height within the pedestrian visibility triangle of the driveways. More specifically, the area shall encompass the area starting at the intersections of the vehicular driveways with sidewalks: beginning at the point where the edge of the sidewalk farthest from the street meets the driveway; thence five feet along the sidewalk; thence diagonally to a point along the driveway five feet from the point of beginning; and thence to the point of beginning. Any wall or fence within the pedestrian visibility triangle will be a height of 36 inches or less.

City File: COA 20-90200056 and Variance 20-54000035

- 5. This variance shall be valid until September 8, 2022, at which time substantial construction of the driveway must be completed. A request for an extension must be received in writing prior to the expiration date.
- 6. Approval of these variances does not grant or imply other variances from the City Code or other applicable regulations.

Appendix A:

Application for COA No. 20-90200056 and Submittals

City File: COA 20-90200056 and Variance 20-54000035



CERTIFICATE OF APPROPRIATENESS

APPLICATION

All applications are to be filled out completely and correctly. The application shall be submitted to the City of St. Petersburg's Planning and Development Services Department, located on the 8th floor of the Municipal Services Building, One Fourth Street North, St. Petersburg, Florida. Laura Duvekot, Historic Preservationist ii, (727) 892-5451 or Laura. Duvekot@stpete.org

		GENERAL INFO	DRM/	TION		
315 22nd Ave NE St. Petersburg, FL 33704				07-31-17-32562-007-0160		
Property Address				Parcel identification No.		
	ric District / Landmark Na g & Elizabeth Prov				Corresponding Permit Nos. 813–382–2277	
	er's Name 22nd Ave NE St. F	Petersburg, FL 33704			Property Owner's Daytime Phone No imbethsavage@gmail.com	
Owner's Address, City, State, Zip Code Kelly Sedivy				Owner's Email 727-776-7906		
	orized Representative (Na	me & Title), if applicable v., 2106 St. Pete. F	13	3716	Representative's Daytime Phone No. sedivykelly@gmail.com	
	TE Address City State				Representative's Email	
7	APPLICATION TYP	E (Check applicable)		TYPE	OF WORK (Check applicable)	
	Addition	Window Replacement		Repair	Only	
	New Construction	Door Replacement		in-Kind	Replacement	
	Demolition	Roof Replacement	•	New In	stallation	
	Relocation	Mechanical (e.g. solar)		Other:		
1	Other: driveway					

AUTHORIZATION

By signing this application, the applicant affirms that all information contained within this application packet has been read and that the information on this application represents an accurate description of the proposed work. The applicant certifies that the project described in this application, as detailed by the plans and specifications enclosed, will be constructed in exact accordance with aforesaid plans and specifications. Further, the applicant agrees to conform to all conditions of approval. It is understood that approval of this application by the Community Planning and Preservation Commission in no way constitutes approval of a building permit or other required City permit approvals. Filing an application does not guarantee approval.

NOTES: 1) It is incumbent upon the applicant to submit correct information. Any misleading, deceptive, incomplete or incorrect information may invalidate your approval.

2) To accept an agent's signature, a notarized letter of authorization from the property owner must accompany the application.

Signature of Owner:	Elegabeth Reweiteler	Date:	5 29 20	
Signature of Represent		Data	5/29/20	
agent/rep as em	s owners will represent as	long as we	are local so	including

COA Application
Craig & Beth Provencher
315 22nd Ave NE
St. Petersburg, FL 33704
imbethsavage@gmail.com
813.382.2277

Dear Ms. Duvekot.

It was nice chatting with you yesterday! Thank you in advance for reviewing our COA application — as mentioned, this application is being submitted on the same day as our Variance application with Jennifer Bryla; details go hand in hand.

As the homeowners of our property for the last 3-years, we're looking to pursue a circular driveway in the front of our lot. We've noted that a) the majority of the houses in our block have this type of driveway so it'll provide a more unified look to maintain & enhance the character of the neighborhood and b) it's often difficult for people/deliveries to find our home hence slowing down along 22nd Ave NE, circling the block and/or stopping all together in front of the house causing a potential traffic incident.

We've met with a driveway company and they've confirmed that the circular shape will fit within the space and take 4-5 days to complete. We still plan on parking in the back for the most part and will utilize the front for ease of deliveries and/or guests. NOTE: We received a revised survey with a sketch & dimensions of the proposed driveway, please see enclosed.

We've been in communication with and have received positive support from ALL of our neighbors; letters & the Neighborhood Worksheet can be found within our Variance application.

Please let us know if anything is missing or interpreted incorrectly.

Thank you very much!

Elizabeth Alma Guil Province

Craig & Beth Provencher

Document Name: City of St. Petersburg Affidavit to Authorize Agent

State of Florida Jurat Notary Certificate

STATE OF FLORIDA COUNTY OF Pinellas

Sworn to (or affirmed) and subscribed by personally appearing before me by physical presence this 29 day of

STEVEN ASSELIN

Notary Public, State of Florida Commission# GG 140125 My comm. expires Oct. 8, 2021

May, 2020, by, ELIZABETH PROVENCHER.

(Signature of notary public

(Name of notary public)

My commission expires:

10/8/21

Official Seal

Personally known

Produced identification X Type of identification produced: FL DL



CERTIFICATE OF APPROPRIATENESS

CHECKLIST, ALTERATIONS

D	Comp	pleted COA application	endriveda
	Appli	cation fee (Confirm w/City Staff, based on type of review)	7010
D)	•	Pian or survey of the subject property: To scale, no larger than 11" x 17" paper or digital submission North arrow Setbacks of structures to the property lines Dimensions, locations of all property lines, structures, parking spaces	
Á		Plans and Elevations: To scale, no larger than 11" x 17" paper Depicts all sides of existing & proposed structure(s)	ine included
	Photo	ographs of the subject property	
Z/		en description explaining how the proposed work compiles with that it is contained.	ne following
	1.	A local landmark should be used for its historic purpose or be adaptively fit is requires minimal change to the defining characteristics of the building and its	nto a new use that s site and environment.
	2.	The distinguishing historic qualities or character of a building, structure, or si shall be preserved. The removal or alteration of any historic material or distinguishes shall be avoided when reasonable.	ite and its environment nctive architectural
	3.	Each property shall be recognized as a physical record of its time, place, and create a false sense of historical development, such as adding conjectural feelements from other buildings without sufficient documentary evidence, shall	eatures or architectural
	4.	Most properties change over time: those changes that have acquired historic	c significance in their

6. Deteriorated historic features shall be repaired rather than replaced. Where the severity of deterioration requires replacement of a distinctive feature, the new feature shall match the old in design, texture, and other visual qualities and, where reasonable, materials. Replacement of missing features shall be substantiated by documentary, physical, or pictorial evidence.

5. Distinctive features, finishes, and construction techniques or examples of craftsmanship that

own right shall be retained and preserved, as appropriate.

characterize a property shall be preserved.

- 7. Chemical or physical treatments, such as sandblasting, that cause damage to historic materials shall not be used. The surface cleaning of structures, if appropriate, shall be undertaken using the gentlest means possible.
- 8. Significant archaeological resources affected by a project shall be protected and preserved if designated pursuant to this section. If such resources must be disturbed, mitigation measures shall be undertaken.

(continued next page)

COA Application
Craig & Beth Provencher
315 22nd Ave NE
St. Petersburg, FL 33704
imbethsavage@gmail.com

813.382.2277

- □ Written description explaining how the proposed work complies with the following evaluation criteria:
 - 1. A local landmark should be used for its historic purpose or be adaptively fit into a new use that requires minimal change to the defining characteristics of the building and its site and environment,

→ We're looking to put a circular driveway into the front of our property. The 3 houses across the street from us and the neighbor on our side of the street all have circular driveways (as do all of the homes on Coffee Pot Blvd behind our alley) so it'll add a more consistent & unified look to the neighborhood block, adding to its historic charm.

- 2. The distinguishing historic qualities or character of a building, structure, or site and its environment shall be preserved. The removal or alteration of any historic material or distinctive architectural features shall be avoided when reasonable.
 - → There will be no adjustments to the building outside of the added driveway. We will also be sure to add a beautiful planting space within the circle for plants/flowers that will increase the charm of the street.
- 3. Each property shall be recognized as a physical record of its time, place, and use. Changes that create a false sense of historical development, such as adding conjectural features or architectural elements from other buildings without sufficient documentary evidence, shall not be undertaken.
 - → agree
- 4. Most properties change over time; those changes that have acquired historic significance in their own right shall be retained and preserved, as appropriate.
 - → agree
- 5. Distinctive features, finishes, and construction techniques or examples of craftsmanship that characterize a property shall be preserved.
 - → agree
- 6. Deteriorated historic features shall be repaired rather than replaced. Where the severity of deterioration requires replacement of a distinctive feature, the new feature shall match the old in design, texture, and other visual qualities and, where reasonable, materials. Replacement of missing features shall be substantiated by documentary, physical, or pictorial evidence.
 - → agree
- Chemical or physical treatments, such as sandblasting, that cause damage to historic materials shall not be used. The surface cleaning of structures, if appropriate, shall be undertaken using the gentlest means possible.
 - → agree
- 8. Significant archaeological resources affected by a project shall be protected and preserved if designated pursuant to this section. If such resources must be disturbed, mitigation measures shall be undertaken.
 - → agree



CERTIFICATE OF APPROPRIATENESS

GENERAL INFORMATION

Purpose

The Historic and Archaeological Preservation Overlay, City Code Section 16.30.070, requires issuance of a Certificate of Appropriateness (COA) prior to any exterior alteration to a locally designated landmark or property within a locally designated historic district. Exterior alterations include, but are not limited to, the following work: changes to walls, roof, or windows; painting unpainted masonry; additions; relocation, and demolition. Building new structures and demolition requests within a historic district, as well as any digging or replacement of plantings on a designated archaeological site also require a COA. The intent of the COA is to ensure that the integrity and character of the individual landmark or historic district is maintained.

Pre-Application Meeting / Wef w Jennifer Brefor 5 21
Applicants are encouraged to schedule a pre-application meeting with Staff prior to an application being accepted. Staff requests that all pre-application meetings be scheduled at least one (1) week prior to the application deadline. Minor maintenance projects can often be approved at this meeting. Pre-application meetings can be scheduled by calling (727) 892-5470 or (727) 892-5451.

At the meeting, staff will determine if the application is appropriate for administrative approval based upon the COA Approval Matrix as per the regulations in the Historic and Archaeological Preservation Overlay. Administrative approvals do not require a public hearing, unless an appeal is filed with the Urban Planning and Historic Preservation Division. Permits must be obtained within 18 months of approval, Staff shall have the discretion to refer any case to the Community Planning and Preservation Commission ("CPPC").

Application Submittal

Only complete applications will be accepted. Complete applications must be filed by 2:00 PM on the application deadline date. Per the CPPC's Rules of Procedure, a maximum of twelve (12) applications may be scheduled for any given public hearing. This limit does not apply to applications which are determined by the Urban Planning and Historic Preservation Division to be appropriate for administrative approval. Applications requiring a public hearing are scheduled in the order received.

Fee Schedule

Commission Review	W	Ste	ff Review
Additions	\$ 300.00	General Application	\$ 50.00
Appeal		Appeal	\$ 250.00
Alterations and Repair	\$ 300.00		
Demolition (primary building)	\$ 1,000.00		
Demolition (accessory structure)	\$ 500.00		
New Construction	\$ 300.00		
Relocation	\$ 500.00		

Site Plans, Floor Plans, and Elevation Drawings

All applications for the CPPC require a detailed, accurate site plan or survey and elevation drawings. Some applications for the CPPC require floor plans as well. Staff strongly encourages applicants to retain the services of a design professional to prepare the required plans. The City is unable to accept site plans, floor plans, or elevations that are incomplete, illegible, unclear, or do not meet the criteria listed on the "List of Required Submittals," Such determinations are made at the discretion of the City.



Certificate of Appropriateness Approval Matrix

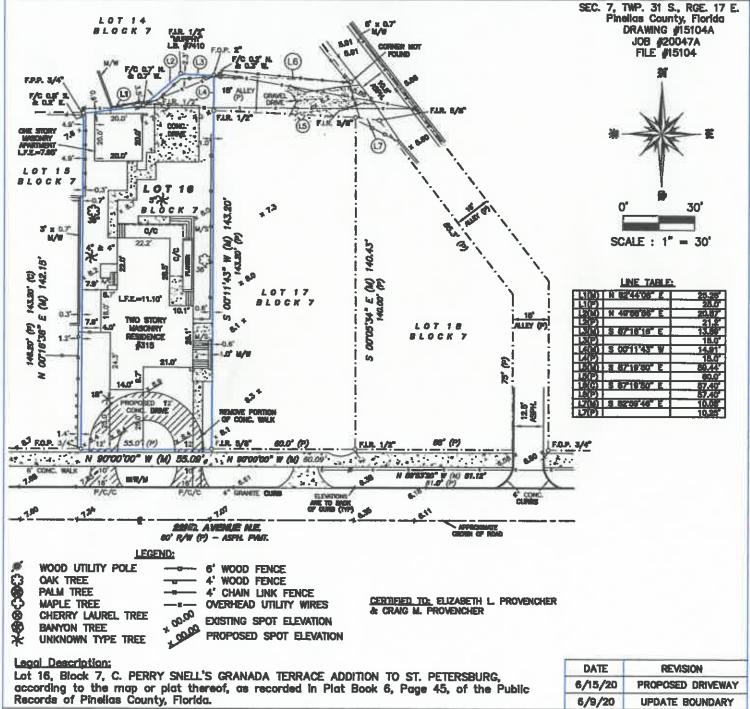
(City Code Section 16.30.0070.2.6, updated February 10, 2015)

www.stpetz.ers	CONTRIBUTING & INDIVIDUAL LANDMARKS			NON-CONTRIBUTING		
	Staff	CPPC	No Review	Staff	CPPC	No Review
ADDITIONS						N -
All		Х			Х	
ARCHAEOLOGY						
Ground disturbing activities	Certifi	cate to Dig	Required	Certifi	cate to Dig	Required
CANVAS AWNINGS						
Installation, removal, or alterations	Х			Х		
CLEANING						200
1. Pressure washing, less than 100 psi			X			Х
2. Other methods and applications	Х			Х		
CARPORTS and PORTE COCHERES						Marie Total
All alterations		Х		Х		
DECKS, PATIOS				100		
1. With a roof		X		Х		
2. Without a roof	Х			Х		
DEMOLITIONS						
1. Primary structures		Х			Х	
2. Accessory structures, historic		Х		Х		1
3. Accessory structures, non-historic	Х			X		
4. Historic additions		Х			Х	
5. Non-historic additions	Х			Х		
DOORS, ENTRIES, AND GARAGE DOORS						
1. Same materials, style, and size	Х			Х		
2. Change in materials or style		Х		X		
3. Change in openings		Х		Х		
4. Entry features	Х			Х		
5. ADA requirements	Х			X		
6. Other alterations	Х			X		
DRIVEWAYS						
1, Change in materials	X			X		
2. Change in size or configuration	Х			Х		
3. New or relocated driveway	Х			Х		
EXTERIOR WALL FINISH						
1. Removal of non-historic material	Х			Х		
originally unpainted surface)	Х			Х		
3. Waterproofing	Х			X		
FOUNDATIONS						
1. Same material, style, and size	Х			Х		
2. Change in material, style, or size		Х		X		
3. Sidewalk vault lights	Х			Х		
INTERIOR ALTERATIONS						
Ad Valorem Tax Exemption Apps ONLY	Х					Х
LANDSCAPE FEATURES						
1. Arbors, pergolas, and gazebos	Х			Х		
2. Permanent water features	Х			Х		
3. Lighting	X			X		
4. Sidewalks	Х			X		
5. Walkways	X			X		
6. Planting or removal, non-historic vegetation			Х			Х
7. Alteraton, planting, removal, historic vegetation	X			Х		
R Other	V			V		



DON ARMSTRONG LAND SURVEYING. LLC

FAST AND ACCURATE SERVICE SINCE 1994 2187 NORTH GREEN RIDGE PLACE — PALM HARBOR, FL 34883 OFFICE: (727) 772—8134 — EMAIL: SKYDOGG559GMAIL.COM FLORIDA CERTIFICATE OF AUTHORIZATION #7609



SURVEYOR'S REPORT:

3) Property may be subject to unrecorded Easements and other Matters not shown in the Public Records of Pineliae County, Florida.

¹⁾ Horizontal & Vertical Datum shown on this Map of Survey has been upon the high a National Geodetic Survey Bench Mark "FEDERAL 6", PID #AGOS11, Elevation = 19.36", NAVD-1988, 3) Horizontal Datum shown on this Map of Survey is based upon the Northerty R/W of 22nd Ave N.E. being N 90'00'00" W (Assumed)
4) This Map of Boundary Survey was completed with the benefit of a Commitment for Title insurance as issued by Londguard Title Services, LLC, 333 Third Ave N., Suite 200, St. Petersburg, R. 33701, Order #6310298, Dated June 11, 2015, underwritten by Commonwealth Land Title insurance Company and is subject to Exceptions 1, 3—A, 3—B, 4, 5, 6, 7 & 8 on shown on Schedule B Section II of said Commitment.

³⁾ No instruments of Record reflecting Ecoments, Rights-of-Way, Restrictions, Covenants, Covenants,

U.S. DEPARTMENT OF HOMELAND SECURITY Federal Emergency Management Agency National Flood insurance Program

OMB No. 1660-0008 Expiration Date: November 30, 2022

ELEVATION CERTIFICATE Important: Follow the instructions on pages 1-9.

Copy all pages of this Elevation Certificate and all attachments for (1) community official, (2) insurance agent/company, and (3) building owner.

				4.7		4		Al min (a) annous a civilan
		TION A - PROPERT	Y INFOR	MATION			FOR INSU	RANCE COMPANY USE
A1. Building Owner's Name Craig M. Provencher and Elizabeth L. Provencher							Policy Num	ber:
A2. Building Street Address (including Apt., Unit, Suite, and/or Bldg. No.) or P.O. Route and Box No. 315 22nd Avenue N.E.						Company N	IAIC Number:	
City St Peteraburg		•		State Florida			ZIP Code 33704	
		and Block Numbers, T Granada Terrace Add					Parcel #07-31-	17-32562-007-0160
A4. Building Use	(e.g., Reside	ntial, Non-Residential	Addition	, Accessory,	etc.)	Residential		
A5. Latitude/Long	jitude: Lat. 2	7 47 32.61" N.	Long. 8	2 37' 52.30"	W,	Horizontal Dal	um: NAD	1927 NAD 1983
A6. Attach at leas	st 2 photogra	ohs of the building if th	ne Certific	ate is being	used to	obtain flood Ins	urance.	
A7. Building Diag	ram Number	1B						
A8. For a building	with a crawle	space or enclosure(s)						
1	- 7	lapace or enclosure(s			0.00			
b) Number of	permanent fi	ood openings in the c	rawispac	e or anclosur	e(s) with	in 1.0 foot abo	ve adjacent gr	nde 0
c) Total net a	rea of flood o	penings in A8.b		0.00 sq ii	i			
d) Engineers	d flood openi	ngs? Yes 🔀	No					
A9. For a building	with an attac	hed garage:						
		had garaga		0.00 sq f				
		ood openings in the a				ahova adjacan	t orada (i	
		penings in A9.b		0.00		apore dajuour	t grado g	
	100			0.00 80				
e) Engineere	a nood openin	nge? ☐ Yes 🔀 🛭	NO					
	Si	ECTION B - FLOOD	INSURA	NCE RATE	MAP (F	TRM) INFORM	RATION	
B1. NFIP Commu City of St Petersb	_	Community Number		B2. County Pinellas				B3. State Florida
84. Map/Panel Number	B5. Suffix	B6, FIRM Index Date	Effe	RM Panel active/ vised Date	B8. Fig Zone(d	ood B9	Base Flood E (Zone AO, use	levation(s) e Base Flood Depth)
1210300217	9	08-18-2009	09-03-2		AE	8.0	0 Feet	
FIS Profi	ie 🖾 FIRM	Base Flood Elevation Community Deter	mined F	Other/Sou	1.5	4.5		
	ration datum i	used for BFE in Item E	39: N		NAV	D 1988 📋	Other/Source:	
		,					otected Area (C	PA)? Yes No
Designation	Date:		CBRS	☐ OPA				

ELEVATION CERTIFICATE

OMB No. 1680-0008 Expiration Date: November 30, 2022

IMPORTANT: in these spaces, copy the corresponding	FOR INSURANCE	E COMPANY USE			
Building Street Address (Including Apt., Unit, Suite, and/o 315 22nd Avenue N.E.	Policy Number:				
	ete orida	ZIP Code 33704	Company NAIC N	Number	
SECTION C – BUILDING E	LEVATION INFO	RMATION (SURVEY R	EQUIRED)		
C1. Building elevations are based on: Construct *A new Elevation Certificate will be required when		Building Under Construction building is complete.	uction* X Finish	ned Construction	
C2. Elevations – Zones A1–A30, AE, AH, A (with BFE) Complete Items C2.a—h below according to the bui Benchmark Utilized: NGS "FEDERAL G" PID #AG	ilding diagram spe	cified in Item A7. In Puer	VAE, AR/A1—A30, A to Rico only, enter	AR/AH, AR/AO. meters.	
indicate elevation datum used for the elevations in	items a) through I	i) below.			
☐ NGVD 1929 ☒ NAVD 1988 ☐ Other Datum used for building elevations must be the sar		rthe BFE.	Chock the me	asurement used.	
a) Top of bottom floor (including basement, crawls	pace or enclosur	e floor)	11.1 X feet	meters	
b) Top of the next higher floor			21.2 X feet	meters	
c) Bottom of the lowest horizontal structural memb	er (V Zones only)		N/A 🔀 feet	meters	
d) Attached garage (top of slab)	,,	"	N/A X feet	meters	
Lowest elevation of machinery or equipment se (Describe type of equipment and location in Cor	9.0 🔀 feet	meters			
	f) Lowest adjacent (finished) grade next to building (LAG)				
g) Highest adjacent (finished) grade next to building	9.2 🔀 feet	meters			
h) Lowest adjacent grade at lowest elevation of de structural support	ock or stairs, include	ling	8.0	meters	
SECTION D - SURVEYOR	R, ENGINEER, O	R ARCHITECT CERTIF	ICATION		
This certification is to be signed and sealed by a land so i certify that the information on this Certificate represent statement may be punishable by fine or imprisonment u	urveyor, engineer, is my best efforts ander 18 U.S. Cod	or architect authorized by interpret the date available, Section 1001.	y law to certify elevable. I understand t	ation information. hat any false	
Ware latitude and longitude in Section A provided by a					
Certifier's Name Donald E. Armstrong Jr.	License Numb 5063	er	SE. ARIA		
Title Owner			NO. 508		
Company Name Don Armstrong Land Surveying, LLC			STATE O	/E/	
Address 2187 N. Green Ridge Place			LAND		
City Paim Harbor	State Florida	ZIP Code 34683	Ne Mrs	16/04/2628 145 ±087	
Signature // //	Date 06-09-2020	Telephone (727) 772-8134	Ext.		
Copy all pages of this Elevation Certificate and all attachm	ents for (1) comme	inity official, (2) Insurance	agent/company, and	d (3) building owner.	
Comments (including type of equipment and location, per Latitude and Longitude were determined using Google & West wall of the building.				cated along the	
	· ·		:		

ELEVATION CERTIFICATE

OMB No. 1660-0008 Expiration Date: November 30, 2022

Check here if attachments.

Handana and an				201 1101 101 101 2012
IMPORTANT: In these spaces, copy the correspo			FOR INSURA	ANCE COMPANY USE
Building Street Address (Including Apt., Unit, Suite, 315 22nd Avenue N.E.	and/or Bidg. No.) or	P.O. Route and Box No.	Policy Number	96:
City	State	ZiP Code	Company NA	IC Number
St Petersburg	Fiorida	33704		
SECTION E - BUILDING FOR ZO	ELEVATION INFO	RMATION (SURVEY NO. 12 A (WITHOUT BFE)	OT REQUIRED)	
For Zones AO and A (without BFE), complete Items complete Sections A, B,and C. For Items E1-E4, us enter meters.	E1-E5. If the Certi e natural grade, if a	ficate is intended to supportunity interests in a supportunity in the interest	rt a LOMA or LOM prement used. In I	AR-F request, Puerto Rico only,
E1. Provide elevation information for the following a the highest adjacent grade (HAG) and the lowers) a) Top of bottom floor (including basement.)	and check the appro at adjacent grade (I	priate boxes to show when AG).	her the elevation	is above or below
crawispace, or enclosure) is b) Top of bottom floor (including basement,		feet me	ters above	or below the HAG.
crawlspace, or enclosure) is				or Delow the LAG.
E2. For Building Diagrams 6–9 with permanent floor the next higher floor (elevation C2.b in the diagrams) of the building is	d openings provide	ping.		
	_	feet [me		or below the HAG.
E3. Attached garage (top of stab) is		feet _ me	ters above	or below the HAG,
E4. Top of platform of machinery and/or equipment servicing the building is	V	[feet _ me	ters above	or below the HAG.
E5. Zone AO only: If no flood depth number is available floodplain management ordinance? Yes	able, is the top of the	ne bottom floor elevated in own. The local official mu	accordance with t at certify this infor	the community's mation in Section G.
SECTION F - PROPERTY O	WNER (OR OWNE	R'S REPRESENTATIVE)	CERTIFICATION	
The property owner or owner's authorized represent community-issued BFE) or Zone AO must sign here.	etive who complete	s Sections A B and F for	Zone A (without s	FEMA-legued or
Property Owner or Owner's Authorized Representati	ve's Name			
Address		City	State	ZiP Code
Signature		Date	Telephone	
Comments				

ELEVATION CERTIFICATE

OMB No. 1660-0008 Expiration Date: November 30, 2022

IMPORTANT: in these spaces, copy the corn	FOR INSURANCE COMPANY USE		
Building Street Address (including Apt., Unit, St. 315 22nd Avenue N.E.	uite, and/or Bldg. No.) or I	P.O. Route and Box No.	Policy Number:
City St Petersburg	State Florida	ZIP Code 33704	Company NAIC Number
SECTION	ON G - COMMUNITY INF	ORMATION (OPTIONAL	-)
The local official who is authorized by law or or Sections A, B, C (or E), and G of this Elevation used in Items G8-G10. In Puerto Rico only, en	Certificate. Complete the	community's floodplain r applicable item(s) and s	nanagement ordinance can complete ign below. Check the measurement
G1. The information in Section C was tak engineer, or architect who is authoriz data in the Comments area below.)	en from other documenta ed by law to certify elevat	tion that has been signed tion information. (Indicate	l and sealed by a licensed surveyor, the source and date of the elevation
G2. A community official completed Section Zone AO.	on E for a building located	d in Zone A (without a FE	MA-issued or community-issued BFE)
G3. The following information (Items G4-	G10) is provided for com	munity floodplain manage	ment purposes.
G4. Permit Number	G6. Date Permit Issued	G6	Date Certificate of Compliance/Occupancy Issued
G7. This permit has been issued for:	New Construction S	ubstantial improvement	
G8. Elevation of as-built lowest floor (including of the building:) basement)	(fe	et meters Datum
G9. BFE or (in Zone AO) depth of flooding at the	he building site:	[6	net meters Datum
G10. Community's design flood elevation:			net meters Datum
Local Official's Name		litte	
Community Name	7	relephone :	
Signature		Date	
Comments (including type of equipment and loc	ation, per C2(e), if applica	able)	
			Check here if attachments.

BUILDING PHOTOGRAPHS

See Instructions for Item A6.

OMB No. 1660-0008 Expiration Date: November 30, 2022

ELEVATION CERTIFICATE

FOR INSURANCE COMPANY USE

IMPORTANT: In these spaces, copy the corresponding information from Section A. Building Street Address (including Apt., Unit, Sulte, and/or Bidg. No.) or P.O. Route and Box No.

Pollcy Number:

City St Petersburg

315 22nd Avenue N.E.

State Florida ZIP Code 33704

Company NAIC Number

if using the Elevation Certificate to obtain NFIP flood insurance, affix at least 2 building photographs below according to the instructions for item A8. Identify all photographs with date taken; "Front View" and "Rear View"; and, if required, "Right Side View" and "Left Side View." When applicable, photographs must show the foundation with representative examples of the flood openings or vents, as indicated in Section A8. If submitting more photographs than will fit on this page, use the Continuation Page.



Photo One

Photo One Caption Front View 06/09/2020

Clear Photo One





Photo Two

Our home, 315 22nd Ave NE





Ariel photo of neighborhood/street, star on our home, 22nd Ave NE down the center with circle driveways across street





Appendix B:

Applications for Variance No. 20-54000035 and Submittals

City File: COA 20-90200056 and Variance 20-54000035

Variance Application **Beth & Craig Provencher** 315 22nd Ave NE St. Petersburg, FL 33704 imbethsavage@gmail.com 813.382.2277

To Whom This May Concern,

Thank you in advance for reviewing our application. This variance application is being submitted on the same day as a request for Certificate of Appropriateness with Laura Duvekot. I spoke with Ms. Duvekot on 6/15 to provide the heads up that we'd be submitting both on the same day and that the details go hand in hand.

As the homeowners of our property for the last 3-years, we're looking to pursue a circular driveway in the front of our lot. We've noted that a) the majority of the houses in our block have this type of driveway so it'll provide a more unified look to maintain & enhance the character of the neighborhood and b) it's often difficult for people/deliveries to find our home hence slowing down along 22nd Ave NE, circling the block and/or stopping all together in front of the house causing a potential traffic incident.

We've met with a driveway company and they've confirmed that the circular shape will fit within the space and take 4-5 days to complete. We still plan on parking in the back for the most part and will utilize the front for ease of deliveries and/or guests. NOTE: We received a revised survey with a sketch & dimensions of the proposed driveway, please see enclosed.

As you'll find in our application, we've been in communication with and have received positive support from ALL of our neighbors; letters & the Neighborhood Worksheet enclosed.

Please let us know if anything is missing or interpreted incorrectly.

Thank you very much!

Eugstah from Grang M. Prouler Craig & Beth Provencher



included in this packet:

- Pre-Application **Meeting Notes**
- Application
- Affidavit to Authorize Agent
- General Information
- Narrative
- Neighborhood Worksheet
- **Public Participation** Report

Planning and **Development Services** Department

Development Review Services

City of St. Petersburg P.O. Box 2842 St. Petersburg, FL 33731-2842 727.893.7471

UPDATED: 03-24-2020

VARIANCE

Application No.

List of Required Submittals

Photographs of the subject property and structure(s)

A Pre-Application Meeting is Required Prior to Submittal. To schedule, please call (727) 892-5498.

Completeness review by City Staff

Page 1 of 9



Pre-Application Meeting Notes

Meeting Date: 05/21/2020	Zoni	Zoning District: NT-3					
Address/Location: 315 22	nd ave ne						
Request: Circular Drivev		rd .					
Type of Application: Variance Staff Planner for Pre-App: Jenni							
Attendees: Ms Provenche	er, Jenni Bryla						
Neighborhood and Business	Associations within 300	feet:					
Assoc.	Contact Name:	Email:	Phone:				
Historic Old Northanst Nhrhd Assoc	John Johnson	Honnanresident@omail.com	917-532-1732				

(See Public Participation Report in applicable Application Package for CONA and FICO contacts.)

Notes: Applicant would like a circular drive in the front yard of the property as to the busy traffic along 22nd Ave. 22nd Ave is on the future major streets map of the Comp Plan. The property was involved in an application in 2016 which required the removal of a circular driveway as a condition of approval. Those notes are attached to this form. Staff likely could not support such a request. The property is in a local historic district and as such the request would need a certificate of appropriateness (COA) to move forward. Applicant shall contact the above neighborhood association with a notice of intent to file the variance application as well as FICO and CONA 10 days prior to submitting to the City and provide evidence to the City.



Application	No.		
--------------------	-----	--	--

All applications are to be filled out completely and correctly. The application shall be submitted to the City of St. Petersburg's Development Review Services Division, located on the 1st floor of the Municipal Services Bullding, One Fourth Street North.

GENERAL INFORMATION					
NAME of APPLICANT (Property Owner): Craig & Elizabeth Provencher					
Street Address: 315 22nd Ave NE					
City, State, Zlp: St. Petersburg, FL 33704					
Telephone No: 813-382-2277 Email Address; imbethsavage@gmail.com					
NAME of AGENT or REPRESENTATIVE: Kelly Sedivy (realter / friend)					
Street Address: 540 Trinity Lane N. 21018					
City, State, Zip: St Pete JFI 33716					
Telephone No: 727-7-76-7906 Email Address: Sedivy Kelly @ gmail com					
PROPERTY INFORMATION: Granada Terrace Add Blk 7 Lot 16					
Street Address or General Location: 315 22nd Ave NE St. Petersburg, FL 33704					
Parcel ID#(s): 07-31-17-32562-007-0160					
DESCRIPTION OF REQUEST: We're requesting to put a circle driveway in the front of our house.					
Adding this will provide a more unified look to the neighborhood block & allow for a safer traffic environment.					
PRE-APPLICATION DATE: 05/21/2020 PLANNER: Jennifer Bryla					

FEE SCHEDULE

1 & 2 Unit, Residential - 1st Variance \$350.00 Each Additional Variance \$100.00
3 or more Units & Non-Residential - 1st Variance \$350.00 Docks \$400.00
Flood Elevation \$300.00

Cash, credit, checks made payable to "City of St. Petersburg"

AUTHORIZATION

City Staff and the designated Commission may visit the subject property during review of the requested variance. Any Code violations on the property that are noted during the inspections will be referred to the City's Codes Compliance Assistance Department.

The applicant, by filing this application, agrees he or she will comply with the decision(s) regarding this application and conform to all conditions of approval. The applicant's signature affirms that all information contained within this application has been completed, and that the applicant understands that processing this application may involve substantial time and expense. Filing an application does not guarantee approval, and denial or withdrawal of an application does not result in remittance of the application fee.

NOTE: IT IS INCUMBENT UPON THE APPLICANT TO SUBMIT CORRECT INFORMATION. ANY MISLEADING, DECEPTIVE, INCOMPLETE, OR INCORRECT INFORMATION MAY INVALIDATE YOUR APPROVAL.

Signature of Owner / Agent*:					5/3	29/	20
*Affidavit to Authorize Agent required, if signed by Agent. Typed Name of Signatory: FLIZARTH	PROVENCY	15R	Relly	ediw	- 4		
		48	1	1			



CITY OF ST. PETERSBURG PLANNING & DEVELOPMENT SERVICES DEPT. DEVELOPMENT REVIEW SERVICES DIVISION

DEVELOPMENT REVIEW COMMISSION AFFIDAVIT TO AUTHORIZE AGENT

I am (we are) the owner(s) and record title holder(s) of the property noted herein
Property Owner's Name: Craig & Elizabeth Provencher
This property constitutes the property for which the following request is made Property Address: 315 22nd Ave NE St. Petersburg, FL 33704
Parcel ID No.: 07-31-17-32562-007-0160
Parcel ID No.: 07-31-17-32562-007-0160 Request: We're requesting to put a circle driveway in the front of our house. Adding this will provide a more unified look to the neighborhood block & allow for a safer traffic environment.
provide a more unified look to the neighborhood block & allow for a safer traffic environment.
The undersigned has(have) appointed and does(do) appoint the following agent(s) to execute any application(s) or other documentation necessary to effectuate such application(s) Agent's Name(s):
This affidavit has been executed to induce the City of St. Petersburg, Florida, to consider and act on the above described property.
Signature (owner): Augustin Marie Signature (owner): Printed Name
Sworn to and subscribed on this date
Identification or personally known:
Notary Signature: Date: Commission Expiration (Stamp or date):
See notary RORM

Document Name: City of St. Petersburg Affidavit to Authorize Agent

State of Florida Jurat Notary Certificate

STATE OF FLORIDA **COUNTY OF Pinellas**

Sworn to (or affirmed) and subscribed by personally appearing before me by physical presence this 29 day of

STEVEN ASSELIN

Notary Public, State of Florida Commission# GG 140125 My comm. expiras Oct. 8, 2021

May, 2020, by, ELIZABETH PROVENCHER.

(Signature of notary public

(Name of notary public)

My commission expires:

Official Seal

Personally known OR

Produced identification X Type of identification produced:

FL DL



NARRATIVE (PAGE 1)

All applications for a variance must provide justification for the requested variance(s) based on the criteria set forth by the City Code. It is recommended that the following responses by typed. Illegible handwritten responses will not be accepted. Responses may be provided as a separate letter, addressing each of the six criteria.

ALL OF THE FOLLOWING CRITERIA MUST BE ANSWERED.

APPLICANT NAR	RATIVE
Street Address: 315 22nd Ave NE St. Petersburg, FL 33704	Case No.:
Detailed Description of Project and Request: We're request	1000011011
will provide a more unified look to the neighborhood block (as everyone e	
We've received confirmation from "Always Reliable" that we have enough room to	
the neighborhood. The project should take 4-5 days.	build it builded to the arrest of the true in the control of the c
What is unique about the size, shape, topography, or lounique characteristics justify the requested variance?	cation of the subject property? How do these
Our house is located in NT-3 & a historic district which requires approval.	
 Are there other properties in the immediate neighborho in a similar way? If so, please provide addresses and a being referenced. 	
Yes, all three houses across the street have this same type of circle driveway, as	well as our immediate neighbor - photos enclosed.
306 22nd Ave NE (across street, blue awnings)	
346 22nd Ave NE (across street, middle home)	
356 22nd Ave NE (across street)	
335 22nd Ave NE (neighbor)	
In addition, all three of the homes on Coffee Pot on the other side of our alley have	a circle driveway.
Note - our house historically had a circle driveway prior to the previous ov	vner dividing the lot in 2.
+ various others along 22nd Ave: DHONE,	234 NE, 135 NE, 125N, 141N
3. How is the requested variance not the result of actions	
We have not taken any actions but we're now requesting to put in a driver	
black + improve the safety of drivers along 22nd Ave NE.	nay to didde a more a mineral and the more a



NARRATIVE (PAGE 2)

All applications for a variance must provide justification for the requested variance(s) based on the criteria set forth by the City Code. It is recommended that the following responses by typed. Illegible handwritten responses will not be accepted. Responses may be provided as a separate letter, addressing each of the six criteria.

ALL OF THE FOLLOWING CRITERIA MUST BE ANSWERED.

	APPLICANT NARRATIVE
	How is the requested variance the minimum necessary to make reasonable use of the property? In what ways will granting the requested variance enhance the character of the neighborhood?
$\overline{}$	ery & personal guests are unable to find our home, often circling the block and slowing down, causing traffic incursions.
Grant	ing the requested variance will provide a more unified look & feel with the immediate surrounding houses (since they all have the circle
drive	way) and allow for a safer traffic environment.
	Vhat other alternatives have been considered that do not require a variance? Why are these alternatives unacceptable?
Then	e is no street parking on 22nd Ave NE. We've instructed delivery people how to navigate our alley and/or park on Brevard however
oftent	imes people will disregard or miss the note, causing a slow down (and even stopping) on 22nd Ave NE as they come up for a delivery.
	n what ways will granting the requested variance enhance the character of the neighborhood?
	response as #4. Granting the variance will provide a more unified look & feel with the immediate surrounding houses (since they all have the
circle	driveway) and allow for a safer traffic environment.
_	



PUBLIC PARTICIPATION REPORT

Application	No.
--------------------	-----

In accordance with LDR Section 16.70.040.1.F., "It is the policy of the City to encourage applicants to meet with residents of the surrounding neighborhoods prior to filling an application for a decision requiring a streamline review or public hearing. Participation in the public participation process prior to required public hearings will be considered by the decision-making official when considering the need, or request, for a continuance of an application. It is not the intent of this section to require neighborhood meetings, (except when the application is for a local historic district) but to encourage meetings prior to the submission of applications for approval and documentation of efforts which have been made to address any potential concerns prior to the formal application process."

NOTE: This Report may be updated and resubmitted up to 10 days prior to the scheduled Public Hearing.

APPL	ICANT	RFPO	RT
	IVAII	NEFU	

S	treet	Ad	dres	s : 315	22nd	Ave	NE	St	Pete	rsbı	urg,	FL	33	704
Mrt s			196 96 9 10 10	man to the same				9 1994	-				10.10	
4	Dod	-11-	-64-	- I I		lla a		88			-1.4			

1. Details of techniques the applicant used to involve the public

(a) Dates and locations of all meetings where citizens were invited to discuss the applicant's proposal

Placed a preliminary letter in neighbor maliboxes outlining our request and alerting them that we'll stop by to discuss further, answer questions, etc.

Door-to-door to discuss our letter, answer questions & ask for support/signatures on the neighborhood worksheet

Friendly conversations while walking the neighborhood

Certificate of mailing notification letters to neighbors within 300 feet

(b) Content, dates malled, and number of mallings; including letters, meeting notices, newsletters, and other publications

2 written notices as outlined above

As process continues, will alert same neighbors of hearings, milestones, variances, approvals, etc.

(c) Where residents, property owners, and interested parties receiving notices, newsletters, or other written materials are located

All addresses found on the neighborhood worksheet + email print-euf

2. Summary of concerns, issues, and problems expressed during the process

Wa, all in Favor

NOTICE OF INTENT TO FILE

A minimum of ten (10) days prior to filing an application for a decision requiring Streamline or Public Hearing approval, the applicant shall send a copy of the application by email to the Council of Neighborhood Associations (CONA) (c/o Judy Landon at variance@stpetecona.org), by standard mall to Federation of Inner-City Community Organizations (FICO) (c/o Kimberly Frazier-Leggett at 3301 24th Ave. S., St. Pete 33712) and by email to all other Neighborhood Associations and/or Business Associations within 300 feet of the subject property as identified in the Pre-Application Meeting Notes. The applicant shall file evidence of such notice with the application.

Date Notice of Intent to File sent to Associations within 300 feet, CONA and FICO: 5/26/20, See enclosed

Attach the evidence of the required notices to this sheet such as Sent emails.



NEIGHBORHOOD WORKSHEET

Applicants are strongly encouraged to obtain signatures in support of the proposal(s) from owners of property edjacent to or otherwise affected by a particular request.

NEIGHBORHOOD WORKSHEET	
Street Address: 315 22nd Ave NE St. Peteraburg, FL 33704 Case No.: Description of Request: We're locking to put a drole driveway in the front of our house. Adding the selection of the neighborhood block and allow for a safer traffic environment.	nis will provide a more unified look
The undersigned adjacent property owners understand the nature of the applic object (attach additional sheets if necessary):	ant's request and do not
Affected Property Address: 325 22nd Ave NE (Immediate neighbor to right, if looking at Owner Name (print): Sera Levelle & Martin Hosedholt	nouse) 7 also sent letter
Owner Signature: And Michigan	
2. Affected Property Address: 335 22nd Ave NE (neighbor two to the right, if looking	at house - has circle driveway)
Owner Name (print): 5 - 2 a June Springton Owner Signature:	> also sent letter
3. Affected Property Address: 2209 Brevard Rd NE (immediate neighbor to left, if ion	okino at house)
Owner Name (crint): Keren Trecene	salso centrates
Owner Signature: Pouc Rangas	
	/
4. Affected Property Address: 305 22nd Ave NE (across the street - has circle driveway)	
Owner Name (orint); William North	y also sent letter
Owner digitalities.	
5. Affected Property Address: 348 22nd Ave NE (across the street - has circle driver	way)
Owner Name (print):-Cherile & Jean Fargo	, also sent letter
Owner Signature: Sean Tay	
6. Affected Property Address: 356 2304 Ave NE (across the street - has circle driveway)	المعجوب محجد
Owner Name (print): Sharekah 3 sames Landers	S also sent letter
Owner Signature:	Sales sent letter
7. Affected Property Address: 2217 Brevard Rd NE (neighbor behind our siley)	
Owner Name (print) /Feler Moore	
Owner Signature: 27	
B. Affected Property Address: 2260 Coffee Pot Blvd NE (neighbor behind our alley)	sent letter
Owner Name (print):	- Julian Control
Owner Signature:	

Doc ID: 90ec3403cf63759ac22f2fcecf20ecb93487708c

* copy since last
heighbor signed
then scanned h
emailed back to vs




NEIGHBORHOOD WORKSHEET

Applicants are strongly encouraged to obtain signatures in support of the proposal(s) from owners of property adjacent to or otherwise affected by a particular request.

	NEIGHBORHOOD WORKSHEET
Desci	t Address: 315 22 Are NE 3370 Case No.: ription of Request: (Livile developed in front of home, Adding this served a work with a look of the high borned Mock was for a Safer traffic and the nature of the applicant's request and do not (attach additional sheets if necessary):
1.	Affected Property Address: 360 2222 AVE NR Owner Name (print): 55m Esfoszto Jalso sent letter Owner Signature: for Capital
2.	Affected Property Address: 7,32 Brevard Rd NE Owner Name (print): Chanda Lawdermitt Salso sent letter Owner Signature:
3.	Affected Property Address: 2276 COTT BY NO YOUR Sent letter Owner Name (print): Extra d (your time)
4.	Affected Property Address 2040 Correct Pot Blod ME Owner Name (print): / Pot Graning Sulso Sent Letter Owner Signature: / Correct Pot Blod Me Owner Signature: / Co
5.	Affected Property Address: 2224 COFFEE POT BLVD, NE Salso sent Owner Name (print): MARK SAMARDZICH Owner Signature:
6.	Affected Property Address: Owner Name (print): Owner Signature:
7.	Affected Property Address: Owner Name (print): Owner Signature:
8.	Affected Property Address: Owner Name (print): Owner Signature:

Notice to neighbors, dropped in 10 surrounding mailboxes 5/26 & 5/27



Beth & Cralg Provencher 315 22nd Ave NE St. Petersburg, Fl. 33704 imbethsavage@gmail.com 813.382.2277

Dear FICO (c/o Kimberly Frazier-Leggett) -

We are the owners of 315 22nd Ave NE, a wonderful home which we've enjoyed for 3 years. Prior to that, we lived @ 304 21st Ave N so we're big fans of the neighborhood & it's charm.

We'd like to pursue a circle driveway in our front yard so please accept this letter as an official notice of intent as we begin the process for a Variance Application. FYI that we had our pre-application meeting with Ms. Jennifer Bryla on 5/21.

The reason for our request is a) we've noted that the majority of the houses on our block have this type of driveway so it'll provide a more unified look, maintaining the character of the neighborhood and b) it's often difficult for people/deliveries to find our home hence slowing down along 22nd Ave NE, circling the block and/or stopping all together in front of the house causing a potential traffic incident.

We appreciate your review and consideration.

Best, Beth & Craig Provencher





Beth Savage < imbethsavage@gmail.com>

Notice of Intent for Variance App HONNA - Provencher / 315 22nd Ave NE

1 message

Beth Savage <imbethsavage@gmail.com>
To: honnapresident@gmail.com
Bcc: Beth Savage <imbethsavage@gmail.com>

Tue, May 26, 2020 at 4:36 PM

Good Afternoon Mr. Johnson -

We are the owners of 315 22nd Ave NE, a wonderful home which we've enjoyed for 3 years. Prior to that, we lived @ 304 21st Ave N so we're big fans of the neighborhood & it's charm.

We'd like to pursue a circle driveway in our front yard so please accept this letter as an official notice of intent as we begin the process for a Variance Application. FYI that we had our pre-application meeting with Ms. Jennifer Bryla on 5/21.

The reason for our request is a) we've noted that the majority of the houses on our block have this type of driveway so It'll provide a more unified look, maintaining the character of the neighborhood and b) It's often difficult for people/deliveries to find our home hence slowing down along 22nd Ave NE, circling the block and/or stopping all together in front of the house causing a potential traffic incident.

We appreciate your review and consideration. Quick heads up that prior to our pre-app meeting, I had reached out via the form on the HONNA website to understand process and Robin Reed had responded back regarding process & that your group will comment at the appropriate time.

Best, Beth & Craig Provencher



Beth Savage <imbethsavage@gmail.com>

Notice of Intent for Variance App CONA - Provencher / 315 22nd Ave NE

1 message

Beth Savage <imbethsavage@gmall.com>
To: variance@stpetecona.org
Bcc: Beth Savage <imbethsavage@gmail.com>

Tue, May 26, 2020 at 4:36 PM

Good Afternoon Ms. Landon -

We are the owners of 315 22nd Ave NE, a wonderful home which we've enjoyed for 3 years. Prior to that, we lived @ 304 21st Ave N so we're big fans of the neighborhood & it's charm.

We'd like to pursue a circle driveway in our front yard so please accept this letter as an official notice of intent as we begin the process for a Variance Application. FYI that we had our pre-application meeting with Ms. Jennifer Bryla on 5/21.

The reason for our request is a) we've noted that the majority of the houses on our block have this type of driveway so it'll provide a more unified look, maintaining the character of the neighborhood and b) it's often difficult for people/deliveries to find our home hence slowing down along 22nd Ave NE, circling the block and/or stopping all together in front of the house causing a potential traffic incident.


We appreciate your review and consideration.

Best, Beth & Craig Provencher Our home, 315 22nd Ave NE





Ariel photo of neighborhood/street, star on our home, 22nd Ave NE down the center with circle driveways across street





335 22nd Ave NE (neighbor 2 to the right, if looking at house)


306 22nd Ave NE (across street)






sorry! printer lost color at last minute










246 22nd Ave NE (narrow width driveway, not far down street) **this lot appears to be less than 60" wide





135 22nd Ave NE (narrow width driveway, not far down street) **this lot appears to be less than 60" wide





141 22nd Ave N (narrow width driveway, not far down street) **this lot appears to be less than 60" wide



2176 Coffee Post Blvd NE (narrow width driveway) **this lot is only 60" wide



536 16th Ave NE (narrow width driveway) **this lot is only 60" wide



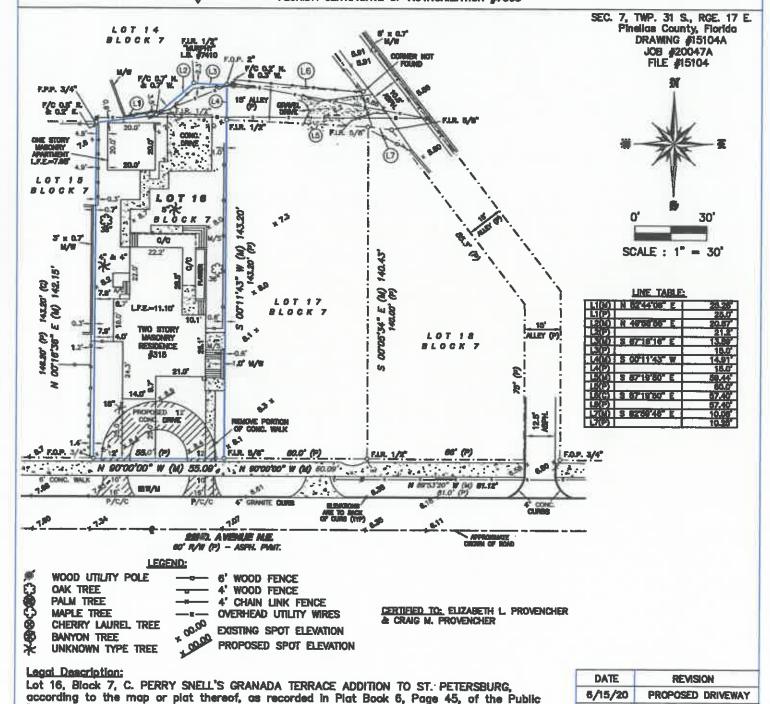






DON ARMSTRONG LAND SURVEYING, LLC

FAST AND ACCURATE SERVICE SINCE 1994 2187 NORTH GREEN RIDGE PLACE — PALM HARBOR, FL 34683 OFFICE: (727) 772—8134 — EMAIL: SKYDOGGS5@GMAIL.COM FLORIDA CERTIFICATE OF AUTHORIZATION #7609



SURVEYOR'S REPORT:

6/9/20

UPDATE BOUNDARY

Records of Pinelias County, Florida.

5) Property may be subject to unrecorded Ecomments and other Matters not shown in the Public Records of Pinelias County, Florida.

¹⁾ Horizontal & Vertical Datum shown on this Map of Survey has been measured to an estimated positional accuracy of 0.10 Feet unless otherwise shown hereon.
2) Vertical Datum shown on this Map of Survey is based upon the high a National Geodetic Survey Bench Mark "FEDERAL G", PID #AGOS11, Elevation = 19.36", NAVD-1988.
3) Horizontal Datum shown on this Map of Survey is based upon the Northerly R/W of 22nd Ave N.E. being N 90'00'00" W (Assumed)
4) This Map of Soundary Survey was completed with the benefit of a Commitment for Title Insurance as issued by Landguard Title Services, LLC, 333 Third Ave N., Suite 200, St. Peturaburg, F. 33701, Order #6310288, Dated June 11, 2015, underwritten by Commonwealth Land Title Insurance Company and is subject to Exceptions 1, 3-A. 3-B, 4, 5, 6, 7 & 8 on shown on Schedule & Section II of edid Commitment.

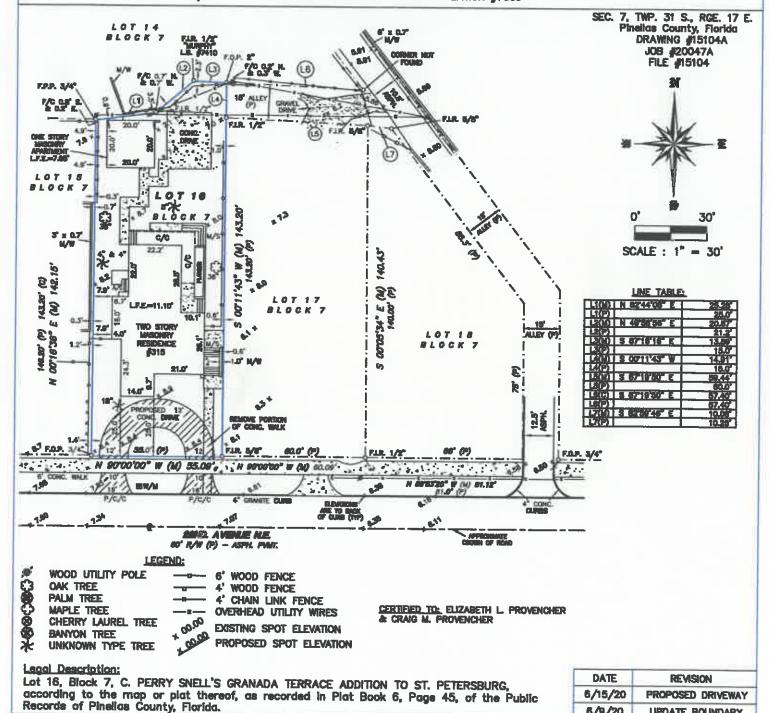
⁶⁾ No Instruments of Record reflecting Ecsements, Rights—of-Way, Restrictions, Covenants, Conditions, Dedications, Assessments, Ordinances, Development Orders, By Lows, Reservations, Set Backs and/or other Matters were provided to this Surveyor unless otherwise shown hereon.

7) The Legal Description shown on this Map of Boundary Survey was provided in the Public Records of Phelias County, Florida.



DON ARMSTRONG LAND SURVEYING, LLC

FAST AND ACCURATE SERVICE SINCE 1994 2187 NORTH GREEN RIDGE PLACE - PALM HARBOR, FL 34883 OFFICE: (727) 772-8134 - EMAIL: SKYDOGGSSGGMAIL COM FLORIDA CERTIFICATE OF AUTHORIZATION #7609



SURVEYOR'S REPORT:

6/9/20

UPDATE BOUNDARY

3-8, 4, 5, 6, 7 & 8 on enown on Schedule & Section H or edd Communent.

5) Property may be subject to unrecorded Essements and other Matters not shown in the Public Records of Pinelias County, Florida.

9) No Instruments of Record reflecting Ecsements, Rights—of—Way, Restrictions, Covenants, Conditions, Declarations, Assessments, Ordinances, Development Orders, By Lowe, Reservations, Sat Backs and/or other listters were provided to this Survey unless otherwise shown hereon.

7) The Legal Description shown on this Map of Boundary Survey was provided in the Public Records of Pinelias County, Florida.

Horizontal &: Vertical Datum shown on this Map of Survey has been measured to an estimated positional accuracy of 0.10 Feet unless otherwise shown hereon.

2) Vertical Datum shown on this Map of Survey is based upon the high a National Goodetic Survey Sench Mark "FEDERAL G", PID #AGOS11, Elevation = 19.36", NAVD-1988.

3) Horizontal Datum shown on this Map of Survey is based upon the Northerty R/W of 22nd Ave N.E. being N 90'00'00" W (Assumed)

4) This Map of Boundary Survey was completed with the benefit of a Commitment for Title Insurance as issued by Landquard Title Services, LLC, 333 Third Ave N., Suits 200, St. Petersburg, Fl. 33701, Order #3310288, Dated Jane 11, 2015, underwritten by Commonwealth Land Title Insurance Company and is subject to Exceptions 1, 3-A, 3-B, 4, 5, 6, 7, 8 8 as shown on Schedule B Section II of sold Commitment.

U.S. DEPARTMENT OF HOMELAND SECURITY Federal Emergency Management Agency National Flood insurence Program

OMB No. 1660-0008 Expiration Date: November 30, 2022

ELEVATION CERTIFICATE

important: Follow the instructions on pages 1-9.

Copy all pages of this Elevation Certificate and all attachments for (1) community official, (2) insurance agent/company, and (3) building owner.

	SEC	TION A - PROPERT	Y INFO			full management		RANCE COMPANY USE
A1. Building Own Craig M. Provence	ner's Name	beth L. Provencher					Policy Num	
A2. Building Stre Box No. 315 22nd Avenue		ncluding Apt., Unit, Su	ite, and/	or Bidg. No.)	or P.O. Ro	ute and	Company N	AIC Number:
City St Peteraburg				State Florida			ZIP Code 33704	
Lot 18, Block 17,	Perry Sneil's	and Block Numbers, T Granada Terrace Add	ax Parce	el Number, Le St Petersburg,	gał Descrip Plat Book	otion, etc.) 6, Page 45, Page	arcel #07-31-	17-32562-007-0160
A4. Building Use	(e.g., Reside	ntial, Non-Residential	, Addition	Accessory,	etc.) Re	ssidential		
A5. Latitude/Long	gitude: Lat. 2	27 47' 32.61" N.	Long.	32 37' 52,30"	W. H	orizontal Datur	n: NAD 1	927 🛛 NAD 1983
: A6. Attach et lea	st 2 photogra	phs of the building if th	ne Certifi	cate is being	used to obt	tain flood insur	ance.	
A7. Building Diag	ram Number	1B :						
A8. For a building	with a crawl	space or enclosure(s)						
a) Square fo	otage of craw	rispace or enciosure(s)		0.00 80	A ft		
b) Number of	permanent fi	ood openings in the c	rawispac	e or enclosur	e(s) within	1.0 foot above	adjacent gra	de 0
c) Total net a	rea of flood o	penings in A8.b		0.00 sq i	n/			
d) Engineers	d flood openi	ngs? 🔲 Yes 🖾	No					
A9. For a building	with an attac	hed garage:						
a) Square for	tage of attac	hed gerage		0.00 sq f	1.			
b) Number of	permanent fi	ood openings in the a	ttached o	carage within	1.0 foot ab	ove adjacent o	rade 0	
		penings in A9.b						
A CONTRACTOR OF THE CONTRACTOR		nga? 🗌 Yes 🔀 I		0.00				
o/ Engineere	a nood obaili	igar [] ias [V]						
	· 3	ECTION B - FLOOD	INSUR/	NCE RATE	MAP (FIR	M) INFORMA	TION	
B1. NFIP Commun City of St Petersbi		Community Number		B2. County Pinelias	Name			B3. State Florida
B4. Map/Panel Number 12103C0217	B6. Suffix	B6. FIRM Index Date 08-18-2009	Eff	RM Panel ective/ vised Date 2003	B8. Flood Zone(s)	B9. B		evation(s) Base Flood Depth)
		Base Flood Elevation Community Deter				entered in Item	B9:	
811. Indicate elev	ation datum (used for BFE in Item B	19: N	GVD 1929	X NAVD 1	1988 🗍 Ot	her/Source:	
B12. Is the building	g located in a	Coastal Barrier Resc	urces Sy	ystem (CBRS	area or O	therwise Prote	cted Area (O	PA)? Tyes X No
Designation				☐ OPA	4 7		11	A. [7]

ELEVATION CERTIFICATE

OMB No. 1660-0008 Expiration Date: November 30, 2022

IMPORTANT: in these spaces, copy the corresponding	JRANC	E COMPANY USE				
Building Street Address (including Apt., Unit, Suite, and/ 315 22nd Avenue N.E.	or Bidg. No.) or P.O. F	Route and Box No.	Policy Nu	mber:		
		IP Code 3704	Company	NAIC N	lumber	
SECTION C - BUILDING E	LEVATION INFORM	ATION (SURVEY R	EQUIRED)			
C1. Building elevations are based on: Construction Drawings* Building Under Construction* Finished Construction *A new Elevation Certificate will be required when construction of the building is complete. C2. Elevations – Zones A1–A30, AE, AH, A (with BFE), VE, V1–V30, V (with BFE), AR, AR/A, AR/AE, AR/A1–A30, AR/AH, AR/AO.						
Complete Items C2.e-h below according to the building diagram specified in Item A7. In Puerto Rico only, enter meters. Benchmark Utilized: NGS "FEDERAL G" PID #AG0511 Vertical Datum: NAVD-88						
Indicate elevation datum used for the elevations in	items a) through h) be	Blow.				
☐ NGVD 1929 ☑ NAVD 1988 ☐ Other Datum used for building elevations must be the sa		9 BFE.	Chack	the me	asurement used.	
a) Top of bottom floor (including basement, crawle	space, or enclosure flo	oor)	11.1		meters	
b) Top of the next higher floor			21.2 X	feet	meters	
c) Bottom of the lowest horizontal structural memi	per (V Zones oniv)		N/A	feet	meters	
d) Attached garage (top of slab)	,		N/A X	feet	meters	
e) Lowest elevation of machinery or equipment se (Describe type of equipment and location in Co	ervicing the building mments)		9.0	feet	meters	
f) Lowest adjacent (finished) grade next to building	ig (LAG)		8.0	feet	meters	
g) Highest adjacent (finished) grade next to build	ng (HAG)		9.2	feet	meters	
h) Lowest adjacent grade at lowest elevation of di structural support	eck or stairs, including		8.0	feet	meters	
SECTION D - SURVEYOR	R, ENGINEER, OR A	RCHITECT CERTIF	ICATION			
This certification is to be signed and sealed by a land surveyor, engineer, or architect authorized by law to certify elevation information. I certify that the information on this Certificate represents my best efforts to interpret the data available, I understand that any false statement may be punishable by fine or imprisonment under 18 U.S. Code, Section 1001.						
Were latitude and longitude in Section A provided by a					if attachments.	
Certifier's Name Donald E. Armstrong Jr.	License Number 5083		1	L. ARLES		
Owner No. 50e3						
Company Name Don Armstrong Land Surveying, LLC						
Address 2187 N. Green Ridge Piace				LAND		
City Palm Harbor	State Florida	ZIP Code 34683	Na	M	PLS 5087	
Signature / /	Date 06-09-2020	Telephone (727) 772-8134	Ext			
Copy all pages of this Elevation Certificate and all attachn	nents for (1) community	official, (2) Insurance	agent/comp	any, and	(3) building owner.	
Comments (including type of equipment and location, p Latitude and Longitude were determined using Google West wall of the building.	Maps. Lowest Machine	ery in item C2 (e) is a	n Air Condil	ioner lo	cated along the	

ELEVATION CERTIFICATE

OMB No. 1660-0008 Expiration Date: November 30, 2022

BEDORTANTA In these succession				Expiration Date	s. November 30, 2022
IMPORTANT: In these space		FOR INSURA	NCE COMPANY USE		
315 22nd Avenue N.E.	ding Apt., Unit, Suite, and/or Bidg. No.) or P.O. Route and B	lox No.	Policy Number	
City	State	ZIP Code		Company NAI	C Number
St Petersburg	Florida	33704			
SECT	ION E - BUILDING ELEVATION IN FOR ZONE AO AND Z	FORMATION (SUR' ONE A (WITHOUT E	VEY NOT (REQUIRED)	
For Zones AO and A (without complete Sections A, B, and C enter meters.	BFE), complete Items E1-E5. If the Ce For Items E1-E4, use natural grade,	ertificate is intended to if available. Check the	support a measuren	LOMA or LOM pent used. In P	R-F request, uerto Rico only,
E1. Provide elevation informathe highest adjacent grada) a) Top of bottom floor (Inc.)	tion for the following and check the ap e (HAG) and the lowest adjacent grade cluding basement.	propriate boxes to sho s (LAG).	ow whether	the elevation is	s above or below
b) Top of bottom floor (in	ure) is	feet	meters	above o	below the HAG.
crawispace, or enclos	ure) is	[] feet	meters	above o	below the LAG.
nia Have sufficial floor felex	9 with permanent flood openings providation C2.b in	ded in Section A Item	s 8 and/or 9	(see pages 1-	-2 of instructions).
the diagrams) of the build	ng is	[feet	meters	above or	below the HAG.
E3. Attached garage (top of st		[] feet	meters	above or	below the HAG.
E4. Top of platform of machine servicing the building is	ery and/or equipment			- shave a	- Distantin (186
	donth number is quellable. In the ten of		meters		below the HAG.
floodplain management or	depth number is available, is the top of dinance? Yes No Uni	known. The local offi	cial must ce	artify this inform	e community's nation in Section G.
SECTIO	N F - PROPERTY OWNER (OR OW	NER'S REPRESENTA	ATIVE) CER	TIFICATION	
The property owner or owner's community-leaved BFE) or Zor	authorized representative who complete AO must sign here. The statements	etes Sections A, B, an	d E for Zon	e A (without a	FEMA-issued or
	thorized Representative's Name	an declicate M, B, and	C SIS COLIS	ct to the best o	и ту кломеоде.
Lichard eviller of eviller & Ma	Lorizad Light esettrative s Maille				
Address		City	Stat		ZIP Code
		V	Otal	9	Zij Code
Signature	,	Date .	Tele	phone	
Comments					
				,	
				Check h	ere if attachments.

ELEVATION CERTIFICATE

OMB No. 1680-0008 Expiration Date: November 30, 2022

IMPORTANT: in these spaces, copy the c	FOR INSURANCE COMPANY USE					
Building Street Address (including Apt., Unit 315 22nd Avenue N.E.	lo. Policy Number:					
City St Petersburg	State Florida	ZIP Code 33704	Company NAIC Number			
SEC	TION G - COMMUNITY	information (option	(AL)			
The local official who is authorized by law of Sections A, B, C (or E), and G of this Eleva used in Itams G8—G10. In Puerto Rico only	tion Certificate. Complete , enter meters.	the applicable Item(s) and	d sign below. Check the measurement			
engineer, or architect who is auth data in the Comments area below	orized by law to certify ele	svation information. (indic	ned and sealed by a licensed surveyor, sate the source and date of the elevation			
or Zone AO.			FEMA-issued or community-issued BFE)			
G3. The following information (Items	34-G10) is provided for c	ommunity noodplain mani	agement purposes.			
G4. Permit Number	G5. Date Permit iss	ued	G8. Date Certificate of Compliance/Occupancy Issued			
G7. This permit has been issued for:	New Construction	Substantial Improveme	nt.			
G8. Elevation of as-built lowest floor (inclusion of the building:	ding basement)		feet meters Datum			
G9. BFE or (in Zone AO) depth of flooding	at the building site:		feet meters Datum			
G10. Community's design flood elevation:	garryang		feet meters Deturn			
Local Official's Name		Title				
Community Name		Telaphone				
Signature		Date				
Comments (including type of equipment and	d location, per C2(a), if an	policable)				
and the first firs	a constant from the contract of the contract o	,				
			Check here if attachments.			

BUILDING PHOTOGRAPHS

See instructions for Item A6.

OMB No. 1660-0008 Expiration Date: November 30, 2022

IMPORTANT: in these spaces, copy the corresponding information from Section A. FOR INSURANCE COMPANY USE Building Street Address (Including Apt., Unit, Suite, and/or Bidg. No.) or P.O. Route and Box No. Policy Number: 315 22nd Avenue N.E.

City St Petersburg

ELEVATION CERTIFICATE

State Florida

ZIP Code 33704

Company NAIC Number

if using the Elevation Certificate to obtain NFIP fixed insurance, affix at least 2 building photographs below according to the instructions for item A8. Identify all photographs with date taken; "Front View" and "Rear View"; and, if required, "Right Side View" and "Left Side View." When applicable, photographs must show the foundation with representative examples of the flood openings or vents, as indicated in Section A8. If submitting more photographs than will fit on this page, use the Continuation Page.



Photo One Caption Front View 06/09/2020

Clear Photo One



Photo Two



CITY OF ST. PETERSBURG

JUL 30 2020

PLANNING & DEVELOPMENT SERVICES

VARIANCE

Application No. _____

All applications are to be filled out completely and correctly. The application shall be submitted to the City of St. Petersburg's Development Review Services Division, located on the 1st floor of the Municipal Services Building, One Fourth Street North.

GENER	AL INFORMATION	
NAME of APPLICANT (Property Owner): Cr	ig & Elizabeth Provenche	r
Street Address: 315 22 nd Ave NE		7
City, State, Zip: St. Petersburg, FL 33704		
Telephone No: 813-382-2277	Email Address: imbeth	savage@gmail.com
NAME of AGENT or REPRESENTATIVE:		
Street Address:		
City, State, Zip:		
Telephone No:	Email Address:	
PROPERTY INFORMATION: Granada Ter	ace Add Blk 7 Lot 16	
Street Address or General Location: 315 22	d Ave NE St. Petersburg, F	L 33704
Parcel ID#(s): 07-31-17-32562-007-0160	NAME AND ADDRESS OF THE PARTY O	
DESCRIPTION OF REQUEST: We're requesti	g to put a circle driveway in	the front of our house. This is
for 2 additional variance requests to COA 20-9	2000056 and Variance 2	20-54000035.
PRE-APPLICATION DATE: 05/21/2020	PLANNER: Jennifer	Bryla
TO SECURIT OF THE SECURITY OF	E SCHEDULE	
1 & 2 Unit, Residential - 1st Variance \$350.0	Each Addition	nal Variance \$100.00
3 or more Units & Non-Residential - 1st Variar	e \$350.00 After-the-Fac	t \$500.00
	Docks	\$400.00
Cash cradit charks n	Flood Elevati "de pavable to "City of St. Petersburg	

AUTHORIZATION

City Staff and the designated Commission may visit the subject property during review of the requested variance. Any Code violations on the property that are noted during the inspections will be referred to the City's Codes Compliance Assistance Department.

The applicant, by filing this application, agrees he or she will comply with the decision(s) regarding this application and conform to all conditions of approval. The applicant's signature affirms that all information contained within this application has been completed, and that the applicant understands that processing this application may involve substantial time and expense. Filing an application does not guarantee approval, and denial or withdrawal of an application does not result in remittance of the application fee.

NOTE:	: IT IS INCUMBENT UPON THE APPLICANT TO SUBMIT CORRECT INFORMATION. $m{A}$	NY MISLEADING,
	DECEPTIVE, INCOMPLETE, OR INCORRECT INFORMATION MAY INVALIDATE YOU	IR APPROVAL.
	2//	

Signature of Owner / Agent*:	Date:	7/27/2020	
*Affidavit to Authorize Agent required, if signed by Agent.			
Typed Name of Signatory: Elizabeth Provencher			





original application.

VARIANCE

NARRATIVE (PAGE 1)

All applications for a variance must provide justification for the requested variance(s) based on the criteria set forth by the City Code. It is recommended that the following responses by typed. Illegible handwritten responses will not be accepted. Responses may be provided as a separate letter, addressing each of the six criteria.

ALL OF THE FOLLOWING CRITERIA MUST BE ANSWERED.

APPLICANT NARRATIVE				
Street Address: 315 22 nd Ave NE St. Petersburg, FL 33704	Case No.:			
Detailed Description of Project and Request: We're request	ting to put a circle driveway in the front of			
our home. We're requesting two additional variances to COA 20-90	2000056 and Variance 20-54000035.			
 A variance to the minimum front yard impervious surface at A variance to allow a circular driveway that is less than 60 to 				
Please reference the original variance application for most details.				
 What is unique about the size, shape, topography, or loca unique characteristics justify the requested variance? 	ntion of the subject property? How do these			
Our house is located in NT-3 & a historic district which requires app	proval. Our house however seems to be			
a unique scenario in that it is on one of the main roads (22nd Ave N	E) with increased traffic. In 2015, prior			
to us owning the home, the lot was split & the previous circular drive	eway was removed. It is said that			
conditions were set stating that vehicular access was to be accomp	lished through the alley however			
delivery services & traffic were different then. Even if we suggest a	delivery vehicle park on the street over			
or come through the back alley, it barely happens - this means circ				
hazards in front of the house creating an unsafe traffic environment				
improve safety on the road and also maintain the look & feel of all the other houses surrounding us with				
The same exterior.				
Are there other properties in the immediate neighborhood in a similar way? If so, please provide addresses and a do being referenced.				
Yes, all three houses across the street have this same driveway, as	s well as our immediate neighbor. Note,			
we have support from all to proceed with the driveway as they agre	e with the traffic safety & uniformity.			
306 22 nd Ave NE (across street, blue awnings)				
346 22 nd Ave NE (across street, middle home)				
356 22 nd Ave NE (across street)				
335 22 nd Ave NE (neighbor)				
Land Blatter B. Alexander Co. March 1997				
In addition, all three homes on Coffee Pot on the other side of our a				
In addition, various homes along 22nd Ave have circular driveways				
Ave NE, 135 22 nd Ave NE & 142 22 nd Ave N which all seem to be le	ess man ou wide) - dictures enclosed in			

We have not taken any actions but we're requesting this to create a more unified look/feel for the neighborhood block

3. How is the requested variance not the result of actions of the applicant?

+ improve safety for drivers & pedestrians along 22nd Ave NE.



NARRATIVE (PAGE 2)

All applications for a variance must provide justification for the requested variance(s) based on the criteria set forth by the City Code. It is recommended that the following responses by typed. Illegible handwritten responses will not be accepted. Responses may be provided as a separate letter, addressing each of the six criteria.

ALL OF THE FOLLOWING CRITERIA MUST BE ANSWERED.

APPLICANT NARRATIVE
4. How is the requested variance the minimum necessary to make reasonable use of the property? In what ways will granting the requested variance enhance the character of the neighborhood?
Delivery & personal guests are unable to find our home, often circling the block & slowing down, causing traffic
Incursions. Granting the requested variance will provide a more unified look & feel with the immediate surrounding
houses (since they all have the circle driveway) and allow for a safer traffic environment.
As for impervious surface area, we will ensure the plants surrounding our home & in the middle of the circle are
appealing & provide character.
5. What other alternatives have been considered that do not require a variance? Why are these alternatives unacceptable?
There is no street parking on 22 nd Ave NE. We've instructed delivery people how to navigate our alley and/or park on
Brevard however oftentimes people will disregard or miss the note, causing a slow down (and even stopping) on 22nd
Ave NE as they come up for a delivery. There are many more deliveries (vs. 2015 when the "condition" was set) given
increase in services & COVID19.
6. In what ways will granting the requested variance enhance the character of the neighborhood?
Granting the requested variance will provide a more unified look & feel with the immediate surrounding houses
(since they all have the circle driveway) and allow for a safer traffic environment.
The state of the s
- 100 to - 1

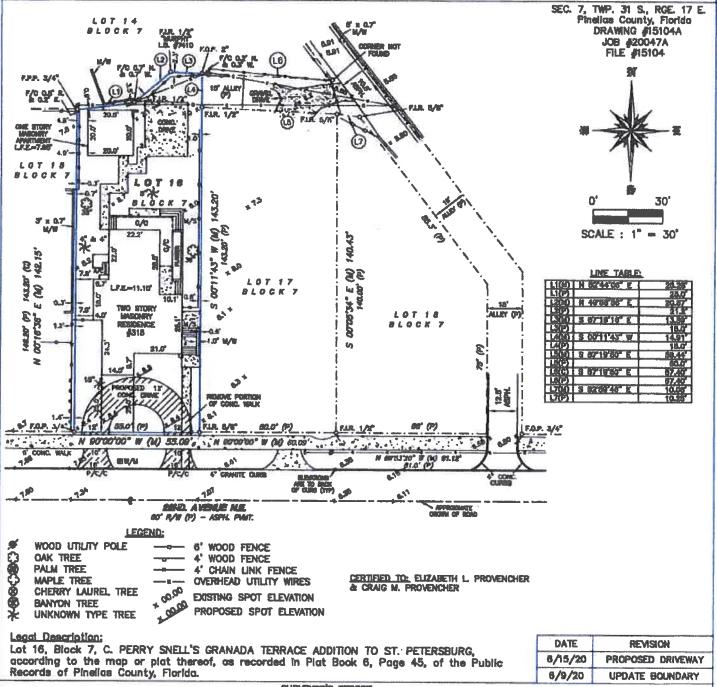
Appendix C:

Site Plan



DON ARMSTRONG LAND SURVEYING. LLC

FAST AND ACCURATE SERVICE SINCE 1894 2187 NORTH GREEN RIDGE PLACE — PALM HARBOR, FL. 34883 OFFICE: (727) 772-8134 — EMAIL: SKYDOGGS58GMAIL.COM FLORIDA CERTIFICATE OF AUTHORIZATION \$7809



SURVEYOR'S REPORTS

SUNVETURES REPORTS

1) Horizontal & Vertical Datum shown on this liap of Survey has been measured to an estimated positional accuracy of 0.10 Feet unless otherwise shown hereon.

2) Vertical Datum shown on this Map of Survey is based upon the high a National Geodetic Survey Bench Mark "FEDERAL G", PID #AGCS11, Elevation = 19.36", NAVD-1988.

3) Horizontal Datum shown on this Map of Survey is based upon the National Geodetic Survey Bench Mark "FEDERAL G", PID #AGCS11, Elevation = 19.36", NAVD-1988.

3) Horizontal Datum shown on this Map of Survey is based upon the National Geodetic Survey Bench Mark "FEDERAL G", PID #AGCS11, Elevation = 19.36", NAVD-1988.

3) Horizontal Datum shown on this Map of Survey is based upon the National Geodetic Survey Bench Mark "FEDERAL G", PID #AGCS11, Elevation = 19.36", NAVD-1988.

3) Horizontal Datum shown on this Map of Survey is based upon the National Geodetic Survey Bench Mark "FEDERAL G", PID #AGCS11, Elevation = 19.36", NAVD-1988.

3) Horizontal Datum shown on this Map of Survey is based upon the National Geodetic Survey Bench Mark "FEDERAL G", PID #AGCS11, Elevation | 19.36", NAVD-1988.

3) Horizontal Datum shown on this Map of Survey is based upon the National Geodetic Survey Bench Mark "FEDERAL G", PID #AGCS11, Elevation | 19.36", NAVD-1988.

3) Horizontal Datum shown on this Map of Survey has been measured to constitute in Survey and Survey Bench Mark "FEDERAL G", PID #AGCS11, Elevation | 19.36", NAVD-1988.

3) Horizontal Datum shown on this Map of Survey has been measured to constitute in Survey and Survey Bench Mark "FEDERAL G", PID #AGCS11, Elevation | 19.36", NAVD-1988.

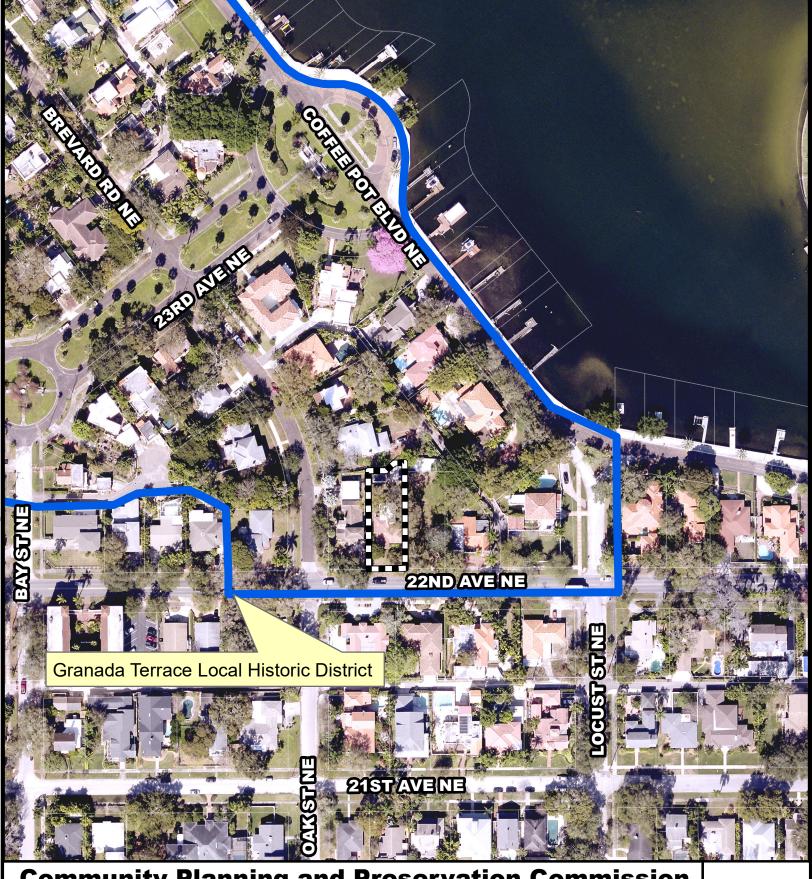
3) Horizontal Datum shown on this Map of Survey has been measured to constitute on survey and survey and survey Bench Mark "FEDERAL G", PID #AGCS11, Elevation | 19.36", NAVD-1988.

3) Horizontal Datum shown on this Map of Survey has been measured to constitute on survey Bench Mark "FEDERAL G", PID #AGCS11, Elevation | 19.36", NAVD-1988.

4) This Map of Survey is benefit of Comments of Comments on Su

Appendix D:

Maps of Subject Property



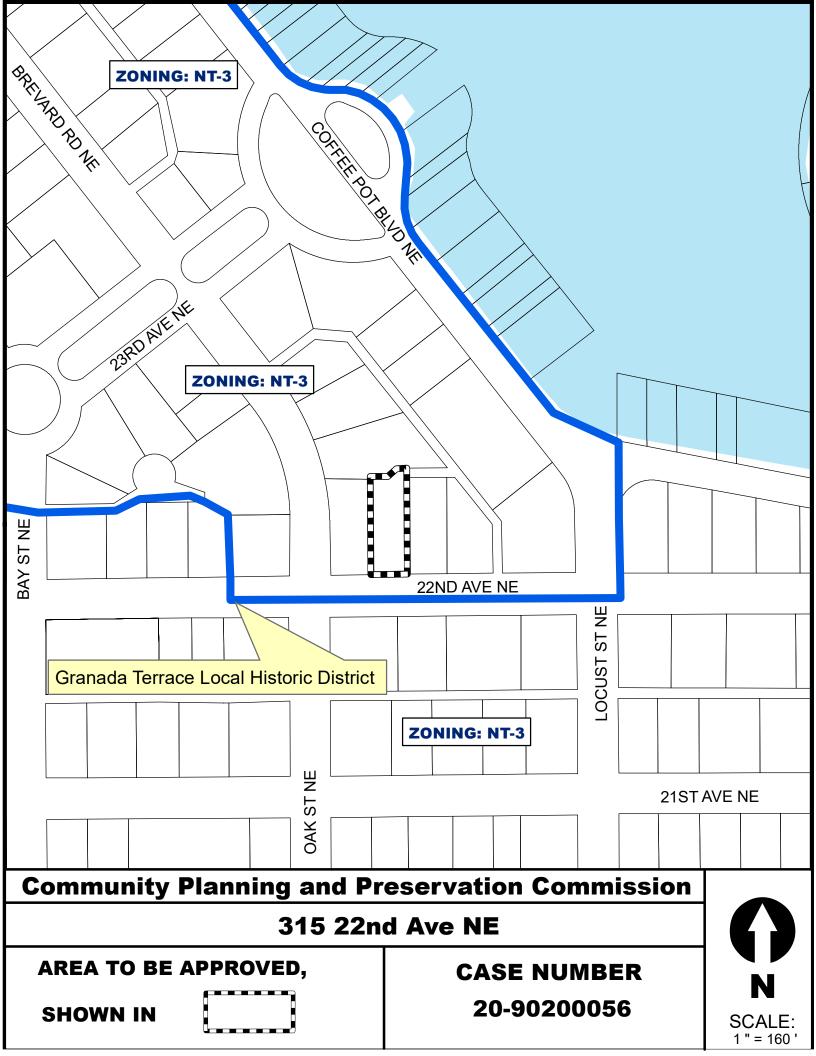
Community Planning and Preservation Commission 315 22nd Ave NE

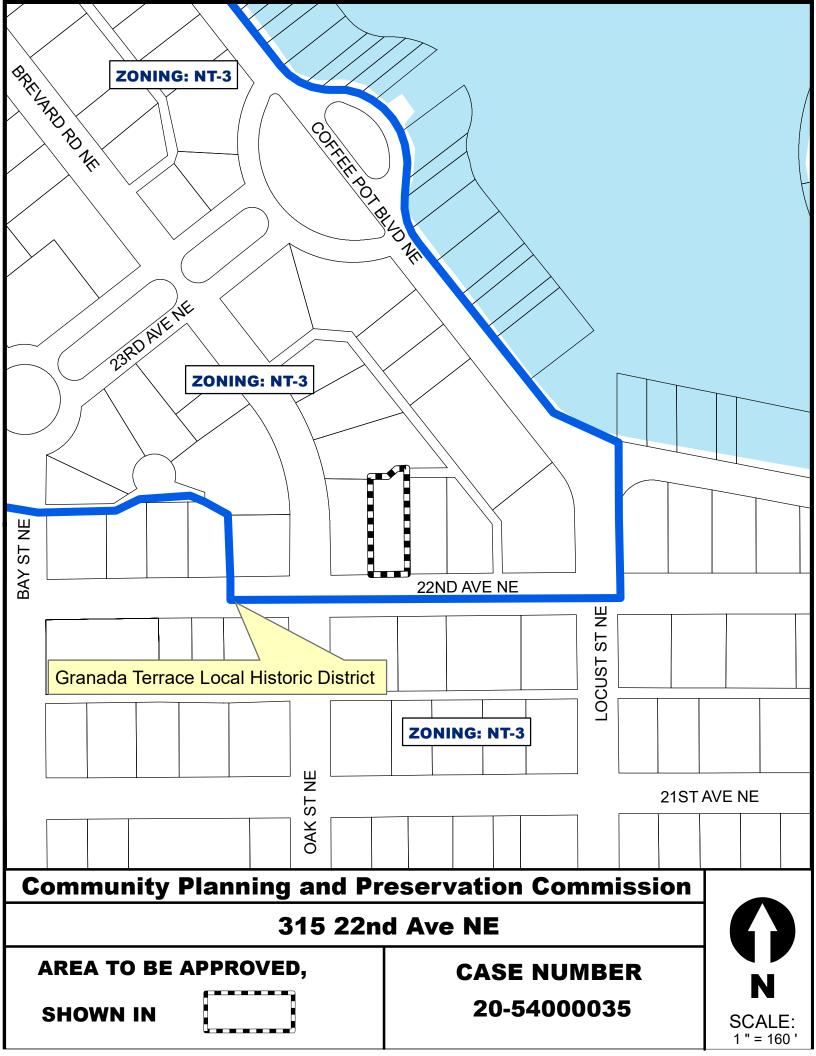
AREA TO BE APPROVED, **SHOWN IN**



CASE NUMBER 20-90200056, 20-54000035







Appendix E:

Public Comments

- A. Public Comments Submitted by Applicant as part of the Variance Application
- B. HONNA Letter received on August 26, 2020

Public Comments

A. Public Comments Submitted by Applicant as part of the Variance Application

May 27th, 2020

Dr. Sera Lavelle & Martin Hoeedholt 325 22nd Ave NE St. Petersburg, FL 33704

To Whom It May Concern,

We are writing in strong support of Beth and Craig Provencher's plans to put in a circular driveway at 315 22nd Ave NE. As the Immediate neighbors of Beth and Craig, we leel strongly that adding a circular driveway, which is a main characteristic of the Spanish Revival style in Granada Terrace, will add further charm and character to our neighborhood as well as ameliorate problems with street parking in the neighborhood. In fact, since most of the immediate neighbors have circular driveways, the case could be made that this type of driveway would be essential for the home to blend In with the defining features of Granada Terrace.

In addition to this fitting In with the aesthetic of the neighborhood, we also feel that this change is necessary for safety reasons. As the immediate neighbors who share a small part of the alley with Beth and Craig, we feel that this creation is necessary for both us and them, as it eliminates problems with people parking in that part of the alley. If there is no front entry for their home, people are much more likely to park in a space that unknowingly could result in blocking the part of the alley that would disallow us from getting out in case of fire or other hazards.

We strongly support the creation of their circular driveway. If you have any questions, please feel free to reach out to us at any time at coffeepotpoolhouserggmail.com or call me, Sera Lavelle, at 917-566-8031 if you have any questions.

Warmest regards,

Dr. Sera Lavelle & Martin Hoeedholt



Bath Savage < Imbethaavaga Qgmall.com>

Circle driveway

Steve Johnston <steve3357@gmali.com>
To: Imbettiæavage@gmall.com

Thu, Jun 11, 2020 at 6:04 PM

Dear Beth and Craig,

As your neighbors just to the east of your property, 335 22nd Ave NE, we are extending our support for your pursuit for constructing a circular driveway in front of your home. This would be a southern elevation off 22nd Ave NE.

We have occupied our property for twenty plus years and can attest to there being a circular driveway some fifteen years ago when Susan and Jack Hutto owned the home. The addition of a circular drive would be aesthetically pleasing and certainly is common along 22nd ave NE between Coffee Pot Btvd. and First ave NE.

Our goal is to protect the integrity and beauty of our neighborhood, and more specifically Grenada Terrace. This addition would be welcome and add value and consistency to our neighborhood.

Sincerely,

Steve and Jan Johnston 335 22nd Ave NE



Beth Savage mail.com

315 22nd AveNE

1 message

James Landers < james@aspenvg.com>
To: imbethsavage@gmaH.com

Mon. Jun 15, 2020 at 2:56 PM

Beth,

My wtfe and I fully support your application for the circular driveway for several reasons.

- 1.1 believe It to a <u>safety</u> issue with folks stopping to deliver packages along 22nd. Eventually, there will be an accident
- 2. All of your adjacent neighbors have circular driveways and this would fit the pattern of the immediate neighborhood.
- 3. All of the direct neighbors that I have spoken to that look directly at your beautiful home SUPPORT your application.

My guess is that those who object to this application likely live many blocks from your home and have not spoken to the neighbors directly adjacent to your home to gamer our opinions. I hope the board listens to the folks that actually live on this street and are your actual neighbors. Best of luck.

Jamas Landers



Bath Savage mbethaavageQgmail.com

Circular Driveway

Jean Fargo <jeanfargo@gmail.com> To: ImbethaavageQgmafl.com Tue, Jun 2, 2020 at 9:53 AM

Hi Beth and Craig,

As your neighbors across the street, we are writing In support of your efforts to have a circular driveway Installed at your home on 315 22nd Ave NE, St Petersburg

We believe that a circular driveway will provide safer conditions for cars traveling along 22nd Ave NE, as delivery trucks will be able to pull into your driveway Instead of stopping traffic along the busy road.

We wish you the best in pursuing this with the city, and if you need anything else, please let us know.

Best, Jeanie & Charlie Fargo 346 22nd Ave NE St. Petersburg, FL 33704 jeanfargo@gmail.com

Dear City of St. Petersburg,

We are happy to see our neighbors, Craig and Beth Provencher add a circular driveway to their home at 3X5 22nd Avenue NE, St. Petersburg, FL 33704. We live directly across 22nd Avenue NE and fully support this project. Many of the homes along 22nd Avenue have these driveways, and for good reason. We believe the style of driveway they have selected improves traffic flow and safety along this main thoroughfare. We wish our neighbors the best in this project and are willing to sign off on any documents to support their efforts.

All the best,

William Norris and Allison Nall

Homeowners, 306 22nd Avenue NE



Beth Savage mbetheavage@gtnall.com

Support for Driveway

Karen Trapane
To: Both Neighbor
the same of th

Tue, Jun 2, 2020 at 2:04 PM

Hi Beth, sending this email in support of your plan to build a circle driveway.

agree with your rationale and would also like to add the house previously had a circle driveway in front so putting one back would not be novel.

Good luck and keep us in the loop.

Thanks,

Karen Trapane

Sent from Yahoo Mail for iPhone



Beth Savage mbethsavage@gmall.eom

315 22nd Ave NE - Advice & Quick Email of Support?

Lydia Ellis <ericandlydia@yahoo.com>
To: Bath Savage <imbethsavage@gmail.com>

Sat, Jun 13, 2020 at 3:27 PM

To Whom it May Concem-

This letter is to show support for our neighbors Beth and Craig Provencher at 315 22nd Ave NE In their proposed circular driveway.

As anyone who has driven in Old Northeast knows, 22nd Ave can at times be quite a busy street There Is no shoulder, no room for cars to park along the curb and no safe place to turn around.

Many of the surrounding properties have a similar style of circular driveway which allows them a safe place to have service vehicles park for short term as well as delivery trucks and guests. The Provencher residence has adequate parking at the rear of their property (our home shares the alley with them) which they will continue to use - the circular driveway would be used only for short term visitors and for turning around.

Please register our support for their proposed circular driveway project

Sincerely, Lydia and Eric Ellis

Sent from my iPhone

> On Jun 13, 2020, at 3:18 PM, Lydia Ellis <ericandlydia@yahoo.com> wrote:

> Hi BethI
[Quotad test! Wddanj



Bath Savage < Imbathsavaga @gmall_com>

315 22nd Ave ME Driveway

Lynn Samardich <sannardich@bhhsflpg.com>
To: Beth Savage <mbethæavage@gmail.com>

Mon, Jun 8, 2020 at 5:36 PM

Although I did not have a chance to sign the petition for your driveway, I am in complete support of it. As the former listing agent on this property It originally had a circular drive in front. At the time I listed the property, the driveway took up the entire front of both lots. In my professional opinion as a licensed agent in this area for 18 years it seems obvious that the property needs to be accessible by the front for both deliveries and guest parking. Also the property just south that Is in Granada Terrace as well has a driveway In front that is on 22nd Ave. I also share the alley with the above property (my address is 2284 Coffee Pot Blvd) and can also attest to the fact that the alley is in poor condition and is difficult for any type of larger vehicles to access due to a resident who moved his wall out and it now encroaches into the alley at a sharp turn.

If any further clarification is needed regarding this email, I can be reached at the attached email or phone number.

Regards, Lynn Samardich

Lynn Samardich
Berkshire Hathaway Florida Properties
2300 4th Street North St. Petersburg FL 33704
727-692-6010 cell
727-828-8680 office
IsamardIch@bhhsflpg.com

What's Your Home Worth?

Get three automated Estimates - Instantly.

No cost, and no obligation.

(Quotori teat hidden)



Beth Savage "> Beth Savage@gmail-com>"> Beth Savage Beth Savage@gmail-com

315 22nd Ave NE Driveway

Peter Galling < Pgalring@outiook.com>To: Beth Savage mbethsavage@gmail.com>

Mon, Jun 15, 2020 at 11:18 AM

Dr. Galling and I fully support your improving 315 22nd Ave NE with a circular driveway. Backing onto busy 22nd avenue is dangerous. Having a circular driveway would make your lives safer (especially with a young family).

Please give me a call if you have any questions.

Sincerely,

Peter Galrtng

Managing Director

Quilty Analytics LLC

360 Central Ave, Suite 800

St. Petersburg, FL 33701

www.quiltyanalytics.com

Peter@ouiltvanalytics.com

M: 727 424-1450

O: 727 828-7601



This email may contain information which is confidential and is intended for the sole use of the individual(s) named in the message header. If you are not the recipient, you are hereby notified that any dissemination, copying or taking of any action in reliance on the contents of this Information is strictly prohibited. If you have received this message In error, please notify the sender of the error and delete Ihis message and attachments. Securities transactions conducted through StillPoint Capital LLC (Tampa, FL) Member FINRA/SIPC.

tQuoted teat rtdisn]



Bath Savage <imbethsavage@gmail.com>

Driveway

griesedlightning@aol.com <griesedlightning@aol.com>
To: lmbethsavage@gmail.oom

Mon, Jun 1, 2020 at 12:10 PM

Beth & Craig,

We received your thoughtful email and can certainly "feel your pain." Dealing with the city is sometimes very difficult and some of the neighborhood activists are ridiculous in their objections.

We fully support your efforts and think your project (and the two of you) would be a wonderful addition to our neighborhood.

Please let us know if there is anything more we can do to help your cause.

Cynthia & Kal 2260 Coffeepot Blvd NE (the Rhino house)

Informatec e-mail / //////-Dean Beth : Craig, We Think a circle diveway at 315 22 Au would for in well. We seggoot your new driving Jan Syrala 360 220 Avery 6/4/2020



Bath Savage < Imbathaavaga Qgmall_com>

Driveway!

1 massage

 Thu, Jun 4, 2020 at 12:24 PM

To whom It may concern:

My name Is Rebecca Schilling, and my husband and I live at 355 21st Ave NE, St. Petersburg, FL 33704. We live Just one block over from the home of Betti and Craig Provencher and am writing in support of their plan for a driveway in front of their home.

As we walk down 22nd Ave so many of the homes have a driveway similar to the me they have planned and We believe it would only serve to add uniformity to the street if they would add one as wefl.

In addition, it seems to me the safety of drivers and walkers on a busy street like 22nd would be helped with a driveway, **i** imagine it would be confusing for delivery and others looking for access to the home to slow down when arriving at the house only to have to figure out how to access **it**

Thanks so much for your Attention to this issue, Rebecca and Stephen Schilling



Bath Savage < |mbethsavafle@gmall.com>

Fwd: Driveway Project

Craig Pravencher <cralgprovenchor@gmail.com>
To: Elizabeth Flan dmbethsavage@gmail.com

Frl, Jun 5, 2020 at 8:27 AM

Sant from my IPhone

Begin forwarded message:

From: Nick Hiller <nphiller@gmail.com> Date: June 3, 2020 at 10:55:46 PM EDT

lb: "craigprovencher@gmail.com" < craigprovencher@gmail.com>

Subject: Driveway Project

HI Beth & Craig

Blair and I wanted to fet you know that you have our full support to erect a driveway on your property. We agree that it is commonplace on your street and in our neighborhood. We also think it would compliment your property well.

Let us know what we can do to support you in any way possible throughout your upcoming project.

Blair & Nick Hiller 2312 Andalusia Way NE

St Petersburg FL, 33704



Bath Savage mbethsavage@gmail.com

Driveway

Chanda Lawdermllk chanda.lawdermilk@gmaS.com To: Imbetheavage@gmail.com

Sat, May 30.2020 at 7:18 PM

Hi Beth.

Just writing to say that I'm fully supportive of you guys making the change to the front of your home. The circle driveway will look really great and mirror some of the other driveways near. I hope you get the approval. Be well. Stay well.

Best, Chanda Lawdermllk 2232 Brevard

Sent from my iPhone

Public Comments

B. HONNA Letter received on August 26, 2020

Laura Duvekot

From: rlreed@tampabay.rr.com

Sent: Wednesday, August 26, 2020 10:34 AM

To: Laura Duvekot

Cc: Charleen McGrath; kimbyflies@yahoo.com; John Peter Barie; Doug Gillespie

Subject: FW: 315 22nd Avenue NE

CAUTION: This email originated from outside of the organization. Do not click links or open attachments unless you recognize the sender and know the content is safe.

Ms. Duvekot,

Please see below for the Historic Old Northeast Neighborhood Association's response to the request for a variance for a circular driveway at 315 22nd Avenue NE. We are also opposed to the request for a COA for the driveway. A circular driveway is particularly inappropriate in a local historic district such as Granada Terrace. We urge you to deny this request for a COA for a circular driveway.

Regards,

Robin Reed

Chair, HONNA Planning and Preservation Committee

From: rlreed@tampabay.rr.com <rlreed@tampabay.rr.com>

Sent: Wednesday, August 26, 2020 10:03 AM

To: 'Ann.Vickstrom@stpete.org' < Ann.Vickstrom@stpete.org>

Cc: Charleen McGrath <treasurer@honna.org>; kimbyflies@yahoo.com; John Peter Barie (jpbarie.architect@gmail.com)

<jpbarie.architect@gmail.com>; Doug Gillespie (dgillespie602@gmail.com) <dgillespie602@gmail.com>

Subject: 315 22nd Avenue NE

Re: 315 22nd Avenue NE

Ms. Vickstrom,

The Historic Old Northeast Neighborhood Association is opposed to the requested variance for a circular driveway at the property located at 315 22nd Avenue NE, including increasing the ISR to 51%, and eliminating the required 60' lot width for a circular driveway.

When this property was subdivided in 2015, the Conditions of Approval clearly stated:

- 1. The circular driveway on 22nd Avenue NE is to be removed and all vehicular access to be accessed through the alley to the north of Lot 17 for both Lots 16 and 17.
- 2. All parking for new and existing structures will need to be located behind the principal structures on each site.
- 3. No variances can be supported by staff for lot 17, or for work on Lot 16 as any hardship would have been self-created by the division of the lots.

Disregarding these conditions of approval, a request for a variance for a circular driveway was submitted in 2016, for a house proposed for Lot 17. HONNA opposed this variance, as did city staff. The staff report stated in part:

"The subject property is a recently created buildable lot as the result of a Lot Split. In recognition of the created subject lot, the City imposed certain conditions. Those conditions were intended to allow for reasonable use of the property while protecting and enhancing neighboring properties and the neighborhood generally. . . Approval of the requested variance(s) would set precedence for future redevelopment in the neighborhood which over time, could alter the existing, valued aesthetic of the neighborhood, of which the adoption of these district regulations in 2007 were crafted to protect and enhance."

The variance was denied by the Commission.

HONNA's Neighborhood Plan of 1990 makes the same point. One of the three primary goals of the plan is to "protect and enhance the unique traditional quality of the neighborhood due to its early 20th century development practices. ." The 2009 update of the Plan further stated that "protecting the unique character of the neighborhood . . . remains the number one goal of this new plan, with a broader recognition of its importance." It goes on to say, ". . .while the introduction of a non-conforming element such as a driveway within the front yard may seem minor in the overall perspective of the neighborhood, . . . this is not the case. When the number of occurrences of these non-conforming elements increases, it significantly changes the character and appearance of the neighborhood."

The property under consideration (as did the neighboring lot) clearly has access to a rear alley, and both lots were subject to the Conditions of Approval in the original Lot Split. We recognize that Conditions of Approval are an important part of the Commission's decision on every case, and urge you to uphold those that were part of the original Lot Split decision.

In addition, the Code requires that lot width be a minimum of 60' to support a circular driveway: "Circular driveways are not allowed on lots less than 60 feet wide." This lot is 55' wide.

In addition, a circular driveway is not environmentally friendly when parking is available elsewhere on the property. This application is seeking to further increase the front yard Impervious Surface Ratio from the maximum allowed 45% to 51%. Flooding and run-off are always a concern when additional paving is added. HONNA does not support increasing the ISR for the purpose of a circular driveway.

The applicant has cited safety as a rationale, but HONNA is finding that pedestrian safety has become the broader issue with more people walking and biking along 22nd Avenue. In fact, recent board discussions have focused on the possibility of requesting a lighted crosswalk at the 22nd Avenue/Locust Street intersection. Two additional curb cuts will only exacerbate this situation for pedestrians.

The Historic Old NE Neighborhood Association urges you to deny this variance request for a circular driveway in the front yard, an increase in ISR, and the elimination of the minimum lot width requirement of 60' for a circular driveway.

Regards,

Robin Reed

Chair, HONNA Planning and Preservation Committee